

Appendix 8.5

Site Plan Indicating Location of Modelled Noise Sources



APPENDIX 8.5 SITE PLAN INDICATING LOCATION OF MODELLED NOISE SOURCES



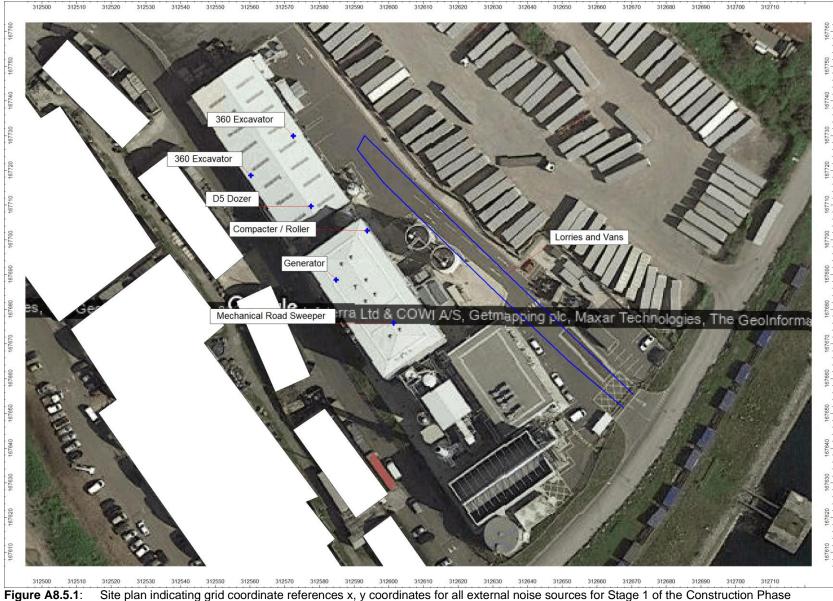






Figure A8.5.2: Site plan indicating grid coordinate references x, y coordinates for all external noise sources for Stage 2 of the Construction Phase





Site plan indicating grid coordinate references x, y coordinates for all external noise sources for Stage 3 of the Construction Phase Figure A8.5.3:



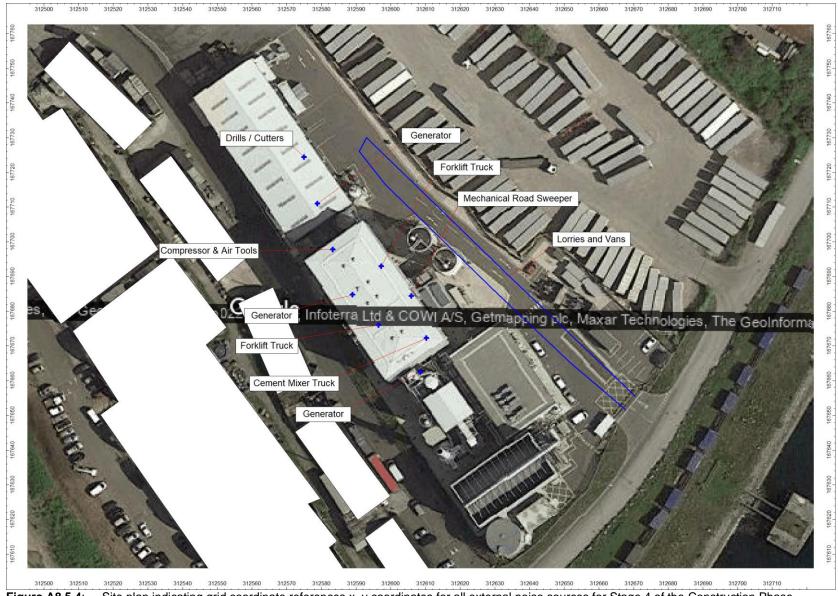


Figure A8.5.4: Site plan indicating grid coordinate references x, y coordinates for all external noise sources for Stage 4 of the Construction Phase



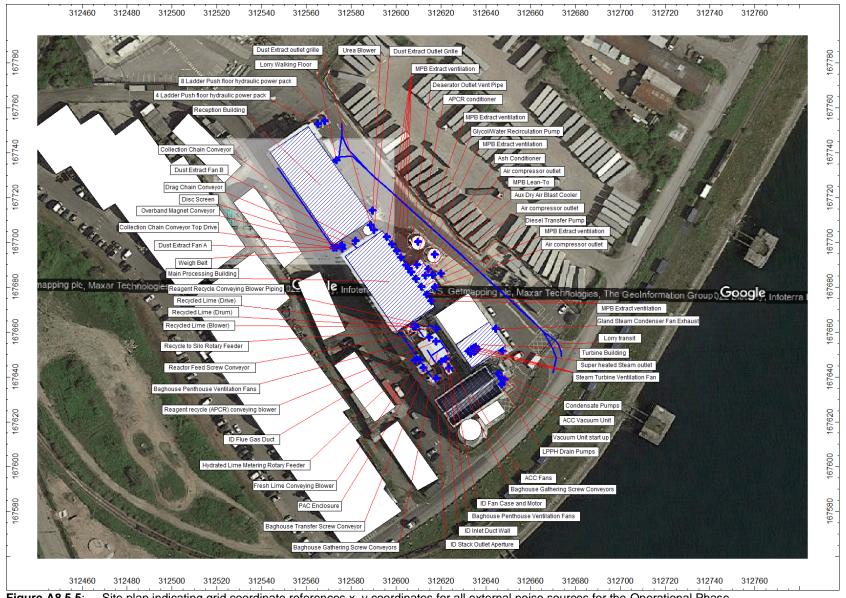


Figure A8.5.5: Site plan indicating grid coordinate references x, y coordinates for all external noise sources for the Operational Phase





Figure A8.5.6: Site plan indicating grid coordinate references x, y coordinates for all external noise sources for the Decommissioning Phase