

COG MOORS WWTW – PROPOSED ADVANCED ANAEROBIC DIGESTION (AAD) PLANT

Cog Moors SINC Botanical Survey

MARCH 2018







CONTACTS

LUCY FAY Principal Ecologist

m +44 (0) 7894 481039 e lucy.fay@arcadis.com Arcadis. Arcadis Cymru House St Mellons Business Park Fortran Road Cardiff CF3 0EY United Kingdom

Arcadis Consulting (UK) Limited is a private limited company registered in England & Wales (registered number 02212959). Registered office at Arcadis House, 34 York Way, London, N1 9AB, UK. Part of the Arcadis Group of Companies along with other entities in the UK.

Cog Moors SINC Botanical Survey

Author	Julie Player
Checker	Lucy Fay
Approver	Samantha Walters
Report No	4798-S-202-HYD-XX-XX-RP-NX-11022
Date	MARCH 2018

VERSION CONTROL

Version	Date	Author	Changes
1	August 2017	Julie Player	Issue of final document
2	November 2017	Lucy Fay	Non-technical summary added
3	March 2018	Lucy Fay	Red line boundary updated

This report dated 27 March 2018 has been prepared for Dwr Cymru Welsh Water ("the client") in accordance with the terms and conditions of appointment dated 01 July 2014 ("the appointment") between the Client and **Arcadis Consulting (UK) Limited** ("Arcadis") for the purposes specified in the Appointment. For avoidance of doubt, no other person(s) may use or rely upon this report or its contents, and Arcadis accepts no responsibility for any such use or reliance thereon by any other third party.

CONTENTS

NON-TECHNICAL SUMMARY

SUMMARY

1	INTRODUCTION AND AIMS	.1
2	BACKGROUND INFORMATION AND PROPOSED DEVELOPMENT	.1
3	LEGISLATION AND POLICY	.3
4	METHODOLOGY	.3
5	RESULTS	.3
6	DISCUSSION	.5
7	CONCLUSION	.6
8	MITIGATION AND ENHANCEMENT	.7
9	REFERENCES	.8

DRAWINGS

Drawing 4798-S-202-HYD-XX-XX-DR-NX-08023 (Rev 02) - Phase 1 Habitat plan - Cog Moors SINC

Drawing 4798-S-202-HYD-XX-XX-DR-XX-06120 (P03) - Proposed Site Development Drawing 4798-S-202-HYD-XX-XX-DR-NX-06127 (P06) – Landscape Mitigation Plan

APPENDICES

Appendix A – Plant species list

Appendix B - Target Notes

Appendix C - Photographic Record

Non-technical Summary

A botanical survey was undertaken of Cog Moors Site of Importance for Nature Conservation to allow accurate assessment of the impacts of the proposed Development at Cog Moors Wastewater Treatment Works.

The survey found that the area surveyed does not meet the criteria for which the site was designated ("Purple Moor-grass and Rush Pasture"); however, it does meet the criteria for designation as "Neutral Grassland/Lowland Meadow".

A number of mitigation measures are proposed to minimise the impacts of the proposed Development on Cog Moors Site of Importance for Nature Conservation including habitat reinstatement and long-term management, protection of retained habitats during construction and management of invasive plants.

SUMMARY

This report presents the results of the Cog Moors Site of Interest for Nature Conservation (SINC) Botanical survey undertaken in support of the planning application for the proposed Advanced Anaerobic Digestion (AAD) plant at Cog Moors Wastewater Treatment Works (WwTW) by Arcadis Consulting (UK) Ltd on behalf of Dŵr Cymru Welsh Water. This report should be read in conjunction with the Preliminary Ecological Appraisal report (dated March 2018) produced by Arcadis Consulting (UK) Ltd.

The proposed AAD plant comprises a number of new process and storage tanks and buildings, together with the demolition of, and modifications to, some existing items of plant and equipment. The Proposed Site Development is shown on Drawing 4798-S-202-HYD-XX-XX-DR-XX-06120 (P03)). The proposed Development is to include a temporary compound within Cog Moors SINC located to the east of the WwTW. The aim of the survey was to undertake a botanical survey within the areas of Cog Moors SINC affected by the proposed Development, in order to identify any potential constraints to the proposed Development and to provide recommendations for appropriate mitigation. SINC habitats are important for their local biodiversity value.

Preliminary Ecological Appraisals were previously undertaken by Mott MacDonald Bentley in October 2016 and Arcadis Consulting (UK) Ltd in November 2016 and March 2018. Cog Moors SINC was identified as part of the desk study and has been designated as a "Purple Moor-grass and Rush Pasture" and described as a series of species-rich rush pastures with neutral grassland and associated wet ditches. Further survey was recommended to allow accurate assessment of the temporary and permanent impacts of the proposed Development.

A range of habitats were identified within the survey boundary including broad-leaved plantation woodland, species-rich semi-improved neutral grassland, marshy grassland, dense continuous scrub, tall ruderal habitat and dry ditches. Indian (Himalayan) Balsam was identified within broad-leaved plantation woodland. The impacts from the proposed development will include the loss of areas of broad-leaved plantation woodland and species-rich semi-improved neutral grassland habitat.

The site is currently designated as "Purple Moor-grass and Rush Pasture" SINC habitat. The current survey of the SINC habitat located within the proposed Development area indicates that it is not of "Purple Moor-grass and Rush Pasture" SINC quality but may be SINC quality "Neutral Grassland/ Lowland Meadow". Any proposed development would need to be in accordance with local policy, in addition to national policy and legislation. Where possible, the ecological value of the site should be maintained and any effect from the proposed Development should be reduced or removed by appropriate mitigation and / or compensation / enhancement measures in line with the Vale of Glamorgan Local Development Plan.

An extensive list of mitigation measures to minimise the impacts of the proposed Development are provided in Section 8 of this report and include:

- habitats affected by the proposed Development will be reinstated and/or mitigated for through the enhancement of existing habitats within the site. These will be managed in the long-term in accordance with a Habitat Management Plan;
- mitigation measures within species-rich semi-improved neutral grassland during and post construction to protect the retained grassland and ensure that the remainder of Cog Moors SINC (outside of the development footprint) is protected and ecological connectivity is maintained; and
- Indian (Himalayan) Balsam within the working areas will be managed in accordance with best practice guidelines and legislation to ensure that it does not spread.

1 Introduction and aims

This report presents the results of a botanical survey of Cog Moors Site of Interest for Nature Conservation (SINC), associated with the proposed Advanced Anaerobic Digestion (AAD) plant at Cog Moors Wastewater Treatment Works (WwTW) undertaken by Arcadis Consulting (UK) Ltd on behalf of Dŵr Cymru Welsh Water (hereafter referred to as Welsh Water). This report should be read in conjunction with the Preliminary Ecological Appraisal report (dated March 2018) produced by Arcadis Consulting (UK) Ltd (Ref 1) (Report number 4798-S-202-HYD-XX-XX-RP-NX-10406 (Rev 05)).

The aim of the survey was to assess the importance of the habitat within Cog Moors SINC to inform appropriate mitigation measures and enhancements.

2 Background information and proposed development

2.1 Site Location

The site is located in the Vale of Glamorgan south of Dinas Powys at grid reference ST 16327 69571 (see Drawing 4798-S-202-HYD-XX-XX-DR-NX-08023 (Rev 02) for the location and survey boundary).

Cog Moors WwTW is situated to the east of the A4055 Cardiff Road, approximately 2km east of Barry and 1km south of Dinas Powys.

The site contains both concrete and steel process tanks, together with a series of process and control buildings and associated items of plant and equipment.

Vehicular and pedestrian access to the site is gained via a private road (Green Lane), which runs in a south easterly direction from its junction with the A4055.

The WwTW site is located within a low-lying landscape, characterised by flat fields separated by ditches. The land rises steeply to the north of the WwTW site (Pop Hill) and is intermittently wooded.

The nearest residential properties to the WwTW site are located at Downs Farm and Brook Cottage, approximately 230m and 290m to the east, respectively. Other residential properties are located, at distances of more than 0.5km, on Ashby Road to the south, along Cross Common Road to the north east and along Sully Road and Cog Road to the east and south, respectively.

The WwTW is well screened in the surrounding landscape, and from most of the surrounding roads and properties, by the localised topography and by existing hedgerows and trees. The only significant views of the WwTW are from nearby public footpaths.

The land use within the immediate surrounding area is predominately agricultural with a residential/industrial estate to the north-east.

2.2 Proposed Development

The proposed AAD plant comprises a number of new process and storage tanks and buildings, together with the demolition of and modifications to some existing items of plant and equipment.

The Proposed Site Development is shown on Drawing 4798-S-202-HYD-XX-XX-DR-XX-06120 (P03).

The proposed development would provide for:

- Additional digestion capacity;
- Conditioning of the sludge generated on the site (dewatering and removal of contaminating rags and plastic);
- Reception facilities for sludge imported to the site from satellite WwTW's;
- Blending of the indigenous sludge and imported sludge;
- A thermal hydrolysis plant (THP), which uses steam to increase the temperature and pressure in a reaction vessel to pre-treat the sludge;
- Boilers to generate the steam for thermal hydrolysis;

- A siloxane plant to remove contaminants from the biogas generated;
- A combined heat and power (CHP) plant to generate useable heat and electricity, which can be used on site, exported to the grid, or both;
- A UV plant to treat some of the final effluent water from the WwTW, to provide better quality process water, for the sludge downstream of thermal hydrolysis;
- Tanks to hold sludge and liquor, resulting from the thickening and dewatering processes;
- A cake storage silo;
- Odour control equipment;
- New internal site access roads and drainage;
- Site clearance and earthworks and new fencing;
- New MCC equipment and control kiosks; and
- Appropriate mitigation planting and ecological mitigation measures.

The proposed development will not involve the use of any hazardous substances in notifiable quantities.

The proposed AAD plant will operate in conjunction with the existing sewage sludge treatment facilities and is located, therefore, on the eastern side of the existing Cog Moors WwTW, adjacent to the existing sewage sludge treatment infrastructure.

Part of the proposed AAD plant would be located within the existing operational area of the WwTW. The balance of the proposed development would be sited immediately to the east of the existing operational area, on an area of woodland, scrub and ruderal vegetation. This area immediately adjacent to the existing WwTW (Cog Moors SINC) is designated for its series of species-rich rush pastures.

Temporary construction compounds would be sited on an area of mown grassland, immediately adjacent to the existing final settlement tanks, and on an area of grassland within Cog Moors SINC to the east of the proposed AAD plant.

Vehicular access to the proposed development would continue to be gained from the A4055 via Green Lane.

In addition, an upgrade to the electricity connection will be required.

2.3 Background Information

A Preliminary Ecological Appraisal of the site was undertaken in October 2016 by Mott McDonald Bentley (Ref 2) and Arcadis Consulting (UK) Ltd in November 2016 and March 2018 (Ref 1). The surveys included a desk study which was undertaken to identify existing ecological information relating to the proposed Development site and its surroundings. The desk study included a search of the local statutory and non-statutory sites within 2 km of the Cog Moors WwTW. Cog Moors SINC is partially located within the proposed Development boundary to the east of the existing WwTW. Cog Moors SINC is categorised as "Purple Moorgrass and Rush Pastures" and described as a "series of rich rush pasture with neutral grassland and associated wet ditches" (Ref 3).

Cog Moors SINC was further assessed in 2010 against National Vegetation Classification (NVC) habitat types as M23 (rush-pasture) with the most notable feature being a small population (at least 10 plants) of Tubular Water-dropwort (*Oenanthe fistulosa*) (a rare plant species in Wales and listed on Section 7 of the Environment (Wales) Act 2016 as a priority species for the conservation of biodiversity) in the south of the site (Ref 4). No precise location information is given but it is considered most likely that this lies outside of the proposed Development footprint given the absence of any suitable damp hollows and depressions within the area surveyed (Ref 1 and 2).

As the Preliminary Ecological Appraisal was undertaken outside of the optimal Phase 1 habitat survey period, it was recommended that the SINC should be visited between May-September when plants are in flower to update the botanical species list for this part of the site and determine whether the site still meets the necessary criteria to qualify as a SINC. The survey should include a specific search for Tubular Water-dropwort between July and September (when the plant is in flower) to determine distribution within the SINC.

3 Legislation and Policy

SINCs are non-statutory sites that are identified to protect areas of substantive nature conservation value at the local level (Ref 3).

Policy MG21 of the Local Development Plan (Ref 5) states that:

"Development proposals likely to have an adverse impact on SINCs or Priority habitats and species will only be permitted where it can be demonstrated that:

- 1. The need for the development clearly outweighs the nature conservation value of the site;
- 2. Adverse impacts on nature conservation and geological features can be avoided:
- 3. Appropriate and proportionate mitigation and compensation measures can be provided: and
- 4. The development conserves and where possible enhances biodiversity interests."

Section 6 of the Environment (Wales) Act 2016 places a duty on public authorities (including statutory undertakers) to 'seek to maintain and enhance biodiversity' and to 'promote the resilience of ecosystems'. Welsh Water have also committed to act in a responsible and sustainable way to maintain and enhance biodiversity (Ref 6).

Where development is permitted which would damage the nature conservation value of the site, such damage must be kept to a minimum. The use of conditions and/or planning obligations to provide appropriate compensatory measures will be considered (Ref 3).

4 Methodology

4.1 Field Survey

A botanical survey was undertaken on the 15th May 2017. This comprised a walkover survey to map Phase 1 habitats present within the site following the standard survey methodology (Ref 7). Plant species lists were compiled (Appendix A), including a note of dominant plant species, uncommon species or species indicative of particular habitat types. Botanical names follow Stace (Ref 8) for higher plants.

The Guidelines for the Selection of Local Wildlife Sites in Wales (2008) (Ref 9) was also referred to, to assess habitats within Cog Moors SINC for its SINC quality.

The survey was undertaken by suitably experienced Arcadis ecologists. The outputs of the surveys include a Phase 1 habitat plan which is illustrated on Drawing 4798-S-202-HYD-XX-XX-DR-NX-08023 (Rev 02), associated Target Notes (TNs) illustrated in Appendix B and a Photographic Record which can be found in Appendix C.

5 Results

The habitats within the proposed Development site of Cog Moors SINC comprised species-rich semiimproved neutral grassland, marshy grassland, broad-leaved plantation woodland, dense scrub and tall ruderal habitat. All of the ditches within the SINC were dry at the time of the survey.

5.1 Broad-leaved Plantation woodland

The survey area contained broad-leaved plantation woodland on embankments as illustrated on Drawing 4798-S-202-HYD-XX-XX-DR-NX-08023 (Rev 02). Trees were semi-mature in age and comprised Ash (*Fraxinus excelsior*) and Silver Birch (*Betula pendula*) predominantly, with small numbers of willow (*Salix* sp.), oak (*Quercus* sp.), Field Maple (*Acer campestre*) and Hazel (*Corylus avellana*) with little understorey. Several mature oak trees were recorded throughout the woodland located in the northern part of the site.

The ground flora within the woodland areas was extremely sparse and comprised species not typically/ solely associated with woodland. These included Hart's-tongue (*Asplenium scolopendrium*), Ground Ivy (*Glechoma hederacea*), Common Nettle (*Urtica dioica*), Creeping Thistle (*Cirsium arvense*), Herb-Robert (*Geranium robertianum*), Wild Teasel (*Dipsacus fullonum*), White Clover (*Trifolum repens*), Broad-leaved

Dock (*Rumex obtusifolius*), Common Reed (*Phragmites australis*), Hogweed (*Heracleum sphondylium*) and Bramble (*Rubus fruticosus* agg.). The woodland located towards the eastern boundary of the site contained several pine trees (*Pinus* sp.) with a denser scrub understory than other woodland on site.

5.2 Dense Continuous Scrub

An area of dense continuous scrub was located along the western, eastern and southern boundaries of the site. Species identified included Bramble and Hawthorn (*Crataegus monogyna*). Several mature Hawthorn and willow shrubs were located along the northern boundary.

5.3 Species-rich Semi-Improved Neutral Grassland

Approximately 0.9 hectares of species-rich semi-improved neutral grassland was located at the centre of the site on a plateau surrounded by young landscape planting (broad-leaved plantation woodland). The grassland supported a large number of herb species but with limited diversity. The sward was approximately 50cm in height and uniform across the field with damper areas around the sloping sides which supported Meadowsweet (*Filipendula ulmaria*), Creeping Cinquefoil (*Potentilla reptans*) and scattered Hard Rush (*Juncus inflexus*) and sedges (*Carex* sp.).

The most abundant grass species identified include Yorkshire-fog (*Holcus lanatus*), Sweet Vernal-grass (*Anthoxanthum odoratum*), Red Fescue (*Festuca rubra*) and Rough Meadow-grass (*Poa trivialis*) with Cock's-foot (*Dactylis glomerata*), Meadow Foxtail (*Alopecurus pratensis*) and False Oat-grass (*Arrhenatherum elatius*), Yellow Oat-grass (*Trisetum flavescens*), and Lesser Quaking-grass (*Briza minor*) being locally frequent or occasional.

Other species identified include Common Vetch (*Vicia sativa subsp. segetalis*), Meadow Vetchling (*Lathyrus pratensis*), Grass Vetchling (*Lathyrus nissolia*), Tufted Vetch (*Vicia cracca*), Hoary Ragwort (*Senecio erucifolius*), Meadow Barley (*Hordeum secalinum*), Soft Brome (*Bromus hordeaceus*) Cut-leaved Crane's-bill (*Geranium dissectum*), Smooth Tare (*Vicia tetrasperma*), Hemlock Water-dropwort (*Oenanthe crocata*) Common Knapweed (*Centaurea nigra*), Bugle (*Ajuga reptans*), Common Fleabane (*Pulicaria dysenterica*) Silverweed (*Argentina anserina*), Germander Speedwell (*Veronica chamaedrys*), Ragged-Robin (*Lychnis flos-cuculi*), Great Willowherb (*Epilobium hirsutum*), Redshank (*Persicaria maculosa*), Curled Dock (*Rumex crispus*), Field Horsetail (*Equisetum arvense*), Common Bird's-foot-trefoil (*Lotus corniculatus*), Greater Bird's-foot-trefoil (*Lotus pedunculatus*) Lesser Pond-sedge (*Carex acutiformis*), Common Spotted-orchid (*Dactylorhiza fuchsii*), Agrimony (*Agrimonia eupatoria*) and Pepper Saxifrage (*Silaum silaus*). Other 'weed' species identified include Bristly Oxtongue (*Picris echioides*), White Clover, Dandelion (*Taraxacum officinale agg.*), Creeping Cinquefoil, Creeping Buttercup (*Ranunculus repens*) and Ribwort Plantain (*Plantago lanceolata*). One southern Marsh-orchid (*Dactylorhiza praetermissa*) was identified within the north-eastern corner of the grassland.

Rush species identified include Soft-Rush (*Juncus effusus*), Hard Rush, and Field Wood-rush (*Luzula campestris*) and were scattered along the boundary of the grassland/woodland.

5.4 Marshy Grassland

Marshy grassland was located along the western area of Cog Moors SINC. Species identified include Soft-Rush, Hard Rush and Field Wood-Rush and comprised large amounts of dense continuous scrub around its boundaries.

5.5 Tall Ruderal

Tall ruderal habitat was located within a north-eastern section of the SINC. Species identified within this area include Common Nettle, Wild Teasel, Common Reed (*Phragmites australis*), Rosebay Willowherb (*Chamerion angustifolium*) and Dog-Rose (*Rosa canina agg*.).

5.6 Dry Ditches

Dry ditches were recorded along the woodland boundaries to the north and west of the site, along the boundary of the tall ruderal habitat to the east and along the boundaries of the marshy grassland to the west

of the site. The plant species identified within and surrounding the ditches (Common Reed, Soft-rush, Hard Rush) would suggest that the ditches are periodically wet (Ref 1).

5.7 Protected/Notable Plant Species

Pepper Saxifrage, a rare plant species in Wales and listed as a Local Biodiversity Action Plan (LBAP) species on the Vale of Glamorgan LBAP (Ref 3), was identified within the SINC during the field survey in May 2017.

Cog Moors SINC citation also highlights the presence of Tubular Water-dropwort, a rare plant species in Wales within the SINC (Ref 4). It is possible that this plant species is present within the footprint of the proposed Development in wetter areas e.g. marshy grasslands.

No records of other notable/rare plant species were identified as part of the desk study.

5.8 Invasive Plant Species

Indian (Himalayan) Balsam (*Impatiens glandulifera*) was identified scattered within the woodland in the northern-western part of the site (see Target Note 1). This species is included in Schedule 9 of the Wildlife and Countryside Act 1981 (as amended) (Ref 10). Section 14 of the Act makes it an offence to plant or otherwise cause these plants to grow or spread in the wild.

6 Discussion

The proposed Development site contains part of Cog Moors SINC which is designated as a "Purple Moorgrass and Rush Pasture" habitat. However, the botanical survey found this part of the SINC supported broad-leaved plantation woodland, scrub, species-rich semi-improved neutral grassland, marshy grassland and tall ruderal habitat.

SINC guidance criteria (Ref 9) states that Purple Moor-grass and Rush Pasture mainly comprise varying combinations of communities M22-M25 of the National Vegetation Classification (NVC) (Blunt-flowered Rush-Marsh Thistle fen-meadow, Purple Moor-grass-Meadow Thistle fen-meadow and Purple Moor-grass-Tormentil mire). Only eight of the 133 indicator species (Quaking Grass, Lesser Pond-Sedge, Common Spotted and Southern Marsh-orchid, Meadowsweet, Greater Bird's-foot-trefoil, Common Fleabane and Ragged Robin) listed for Purple Moor-grass and Rush pasture within the SINC criteria were identified on site and no Purple Moor-grass was recorded within the survey boundary. The current study indicates that the habitats recorded within the boundary of the proposed works do not qualify as being "Purple Moor-grass and Rush Pasture".

The current study indicates that the grassland may be of neutral grassland/ lowland meadow grassland SINC quality as it contains 15 of the 103 indicator species for this habitat (Agrimony, Bugle, Quaking Grass, Common Knapweed, Common Spotted-orchid, Meadow Fescue, Grass and Meadow Vetchling, Common Bird's-foot-trefoil, Field Woodrush, Hoary Ragwort, Pepper Saxifrage, Red Clover, Tufted Vetch, and Yellow Oat-grass). Guidance published by the South Wales Wildlife Sites Partnership (Ref 9) indicates that species-rich semi-improved grasslands should be considered as Wildlife Sites. Species-rich grasslands are those that contain at least 8 indicator species listed within the Wildlife Site Guidance.

Cog Moors SINC was assessed in 2010 (Ref 4) against NVC habitat types and appeared to be closer to M23 (rush-pasture) than MG10 (lowland meadow). Soft-Rush and Hard-Rush were dominant species at the time of the assessment, with Common Fleabane, Greater Bird's-foot-trefoil, Glaucous sedge (*Carex flacca*), Creeping Bent and Creeping Buttercup being abundant.

The assessment identified that the SINC may have undergone some agricultural practices in the past to improve the vegetation as Perennial Rye-grass (*Lolium perenne*), Meadow Foxtail and White Clover were identified within grassy areas on site. Tubular Water-dropwort (a rare plant species in Wales) is reportedly present within the SINC. No Tubular Water-dropwort was identified within the proposed Development area during a survey for the plant undertaken by Arcadis Ecologists on the 29th June 2017 and no wet depressions or ditches suitable for this species were recorded on site.

The grassland within the part of Cog Moors SINC surveyed does not fall into the SINC categories Calcareous or Lowland Dry Acid Grasslands as it contains limited or none of the key indicator species listed within the Wildlife Site Guidance.

The scrub habitat on site is not of SINC quality as it is not species-rich and has limited structural diversity (Ref 9).

The broadleaved-plantation woodland on site does not qualify as Wood Pasture and Parkland or Native Woodlands SINC. The plantation woodland predominately consists of young immature trees, with sparse ground flora consisting of common species not solely associated with woodland.

Approximately 0.36 ha of broad-leaved plantation woodland (located on the western boundary of the site), 0.09 ha dense scrub and 0.02 ha marshy grassland within Cog Moors SINC will be lost to the proposed Development and approximately 0.28 ha of species-rich, semi-improved neutral grassland will be affected by installation of a high voltage (HV) cable and placement of a temporary compound during the construction phase.

Given the small area of species-rich semi-improved neutral grassland affected by the proposed works, the recommendations of restoration and enhancement of Cog Moors SINC post-construction, and recommendations for enhancement of the existing WwTW, the effect of the proposed Development is not considered to be significant.

A large proportion of the broad-leaved plantation woodland requiring removal is unmanaged with a dense canopy that reduces the ingress of light into the woodland, reducing the species diversity of ground flora. Although the proposed Development will lead to fragmentation of the woodland to accommodate the buried HV cable, the works footprint has been minimised to ensure a tree line/woodland strip will be retained around the top of the embankment to maintain connectivity. Due to the nature of the habitat loss the effect of the proposed Development is not considered to be significant, and compensatory planting within the site is proposed.

It is noted that the site supports Indian (Himalayan) Balsam, within areas of broad-leaved plantation woodland, which if left unmanaged is likely to result in the deterioration of the existing habitats and decline in botanical species diversity, over time. Any development within the site would need to ensure that the Schedule 9 species recorded are not disturbed and/or spread, and that eradication is achieved where possible (in accordance with best practice guidance).

7 Conclusion

A range of habitats have been recorded within the boundary of Cog Moors SINC including broad-leaved plantation woodland, species rich semi-improved neutral grassland, marshy grassland, dense continuous scrub, tall ruderal habitat and a number of dry ditches. The impacts from the proposed Development will include loss of broad-leaved plantation woodland habitat and species-rich semi-improved neutral grassland.

The site is currently designated as "Purple Moor-grass and Rush Pasture" SINC habitat. Although the current study of the SINC habitat located within the proposed Development area has concluded that it is not this habitat type, it may nevertheless be of SINC quality as neutral / lowland meadow grassland. Any proposed Development would need to be in accordance with local policy, in addition to national policy and legislation.

The Vale of Glamorgan Local Development Plan Background Paper (Ref 3) states that '*Planning permission* will not be granted for development which has a significant adverse effect on local nature conservation/geological interests or integrity of landscape features, unless the importance of the development outweighs the value of the substantive interests present.

Where development is permitted which would damage the nature conservation value of the site, such damage will be kept to a minimum. The use of conditions and/or Planning Obligations to provide appropriate compensatory measures will be considered'.

As such, the ecological value of the site will be maintained and any effect from the proposed Development will be reduced or removed by appropriate mitigation and / or compensation / enhancement measures' in line with the Vale of Glamorgan Local Plan.

8 Mitigation and Enhancement

The following mitigation and enhancement measures will be implemented to reduce the scale of the impact of the proposed Development on biodiversity.

• Where any habitats are lost for the proposed Development, these habitats will be reinstated and/or their loss mitigated for through the enhancement of existing habitats within the site and/or creation of new habitats of nature conservation value within the site. This will be achieved by:

- stripping and storing topsoil from the areas of Cog Moors SINC that will be directly impacted by the installation of the HV cable and temporary construction compound. On completion of construction works, these areas will be reinstated with the stripped topsoil. The seed bank will be allowed to regenerate naturally with any remedial measures identified during monitoring undertaken as part of the Habitat Management Plan (Ref 11);

- soil stripping/storage/reinstatement will be carried out under an Ecological Method Statement and overseen by an Ecological Clerk of Works (ECoW);

- improving long-term management of retained areas of woodland to improve biodiversity; - aligning the HV cable along the woodland edge where possible to minimise fragmentation. Impacted areas will be restored as grassland to create a woodland ride effect; and - improving long-term management of amenity grassland within the existing WwTW site to improve biodiversity.

These mitigation/compensation measures are shown on Drawing 4798-S-202-HYD-XX-XX-DR-NX-06127 (P06).

- Remaining habitats within the SINC and existing WwTW will be subject to long-term management (as documented within the Habitat Management Plan (Ref 11)) to maintain and enhance their nature conservation value. The Management Plan sets out suitable prescriptions for the long-term management of retained and newly created habitats post development and includes details of any monitoring required post development, i.e. to provide information on changes in habitat condition and any remedial measures that may be required.
- Where possible, opportunities have been included to create additional habitats within the site, which enhances its ecological value, and/or through management to enhance the ecological value of existing/retained habitats as shown on Drawing 4798-S-202-HYD-XX-XX-DR-NX-06127 (P06) (e.g. improved management of ditches for amphibians, provision of bat and bird boxes and habitat piles for reptiles).
- Adequate resources will be made available by the client, for the long-term maintenance and management of the retained habitats, in line with the objectives and prescriptions set out in the Habitat Management Plan (Ref 11).
- Mitigation measures will be put in place to ensure that the remainder of Cog Moors SINC is
 protected during and post-construction and ecological connectivity is maintained. For example: track
 mats laid down to ensure minimal damage to the topsoil from vehicles, fencing to prevent
 vehicles/machinery straying into retained habitat and the implementation of standard good site
 practices and pollution control measures during site clearance and construction would ensure that
 the watercourses are not adversely affected by dust, uncontrolled surface water run-off,
 inappropriate storage of materials and inappropriate refuelling of machinery.
- Indian (Himalayan) Balsam was identified on site. The location of the plant has been mapped and described within the Preliminary Ecological Appraisal (Ref 1). Indian (Himalayan) Balsam within the working areas will be managed in accordance with current best practice guidelines and legislation to ensure that it is not spread during construction. Long-term management will aim to achieve eradication of Indian (Himalayan) Balsam.

9 References

Ref 1: Arcadis Consulting (UK) Ltd (2018). Cog Moors WwTW - Proposed Advanced Anaerobic Digestion (AAD) Plant. Addendum Preliminary Ecological Appraisal (Rev 5) (Report number 4798-S-202-HYD-XX-XX-RP-NX-10406).

Ref 2: Mott MacDonald Bentley (2016). Cog Moors WwTW South Sludge Strategy - Preliminary Ecological Appraisal (P02).

Ref 3: Vale of Glamorgan Council (2013). Vale of Glamorgan Local Development Plan 2011-2026. Identification of SINCs and Priority Habitats (Background Paper). www.valeofglamorgan.gov.uk/Documents/Living/Planning/Policy/LDP-2013/25_LDP_Identification_of_SINCs_2013.pdf [Accessed online June 2017]

Ref 4: Soltys Brewster (for Vale of Glamorgan Council) (2010). Identification of SINC's and Priority Habitats – Appendix 1.

https://www.valeofglamorgan.gov.uk/Documents/Living/Planning/Policy/LDP/Background%20Papers/Identific ation_of_SINCs_and_Priority_Habitats_Appendix_1.pdf [Accessed 4th July 2017].

Ref 5: Vale of Glamorgan Council (2017). Vale of Glamorgan Local Development Plan 2011-2026. Written Statement.

Ref 6: Dwr Cymru Welsh Water (2017). Making Time for Nature: Dwr Cymru Welsh Water's plan for maintain and enhancing biodiversity.

Ref 7: Joint Nature Conservation Committee (JNCC) (2010). Handbook for Phase 1 Habitat Survey: A Technique for Environmental Audit.

Ref 8: Stace, C. (2010). New Flora of the British Isles Third Edition. Cambridge University Press.

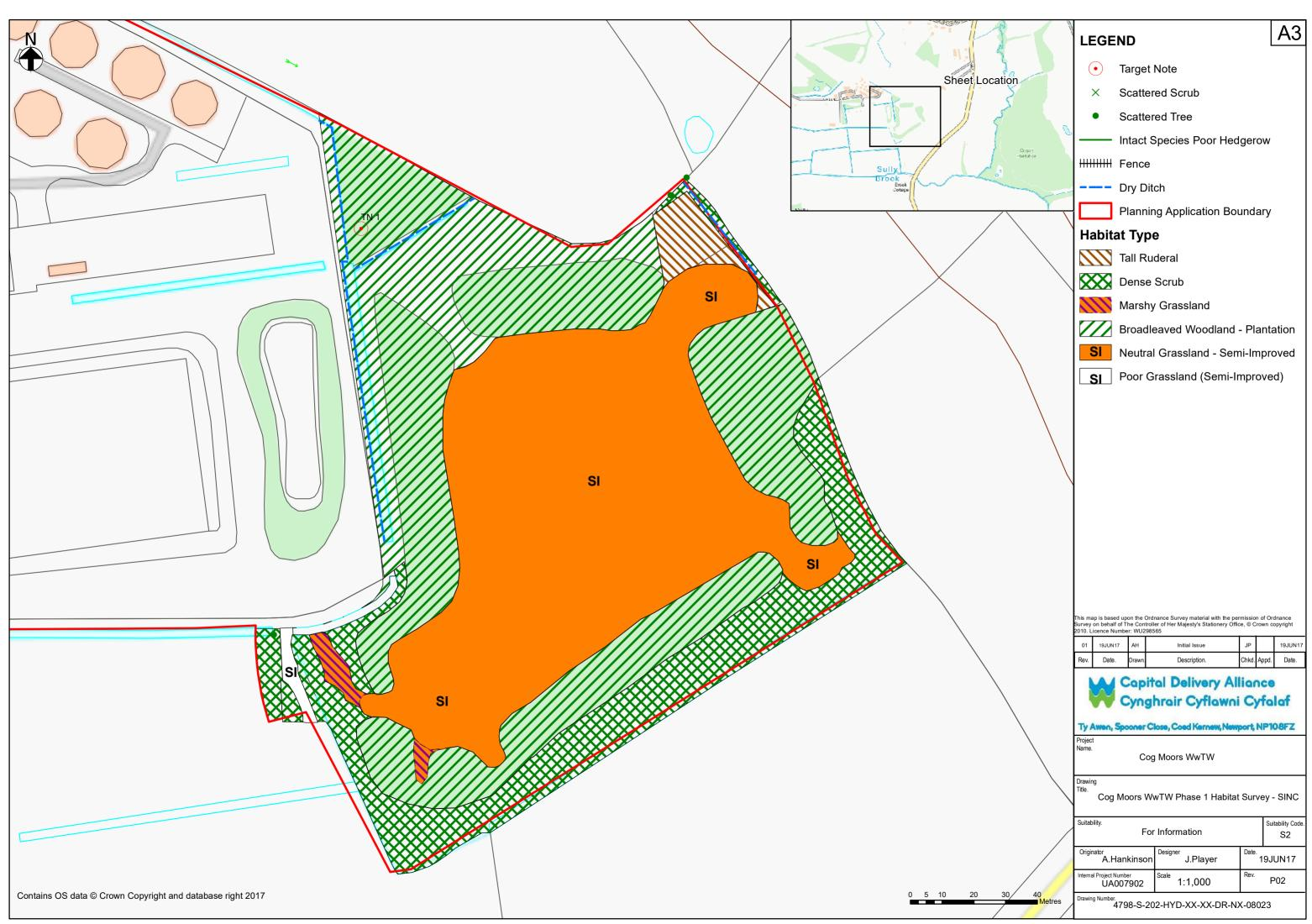
Ref 9: The South Wales Wildlife Sites Partnership, 2004. Guidelines for the Selection of Wildlife Sites in South Wales.

Ref 10: The Wildlife and Countryside Act, 1981, HMSO.

Ref 11: Arcadis Consulting (UK) Ltd (2018). Cog Moors WwTW - Proposed Advanced Anaerobic Digestion (AAD) Plant. Habitat Management Plan (Rev 2) (Report number 4798-S-202-HYD-XX-XX-RP-NX-10199).

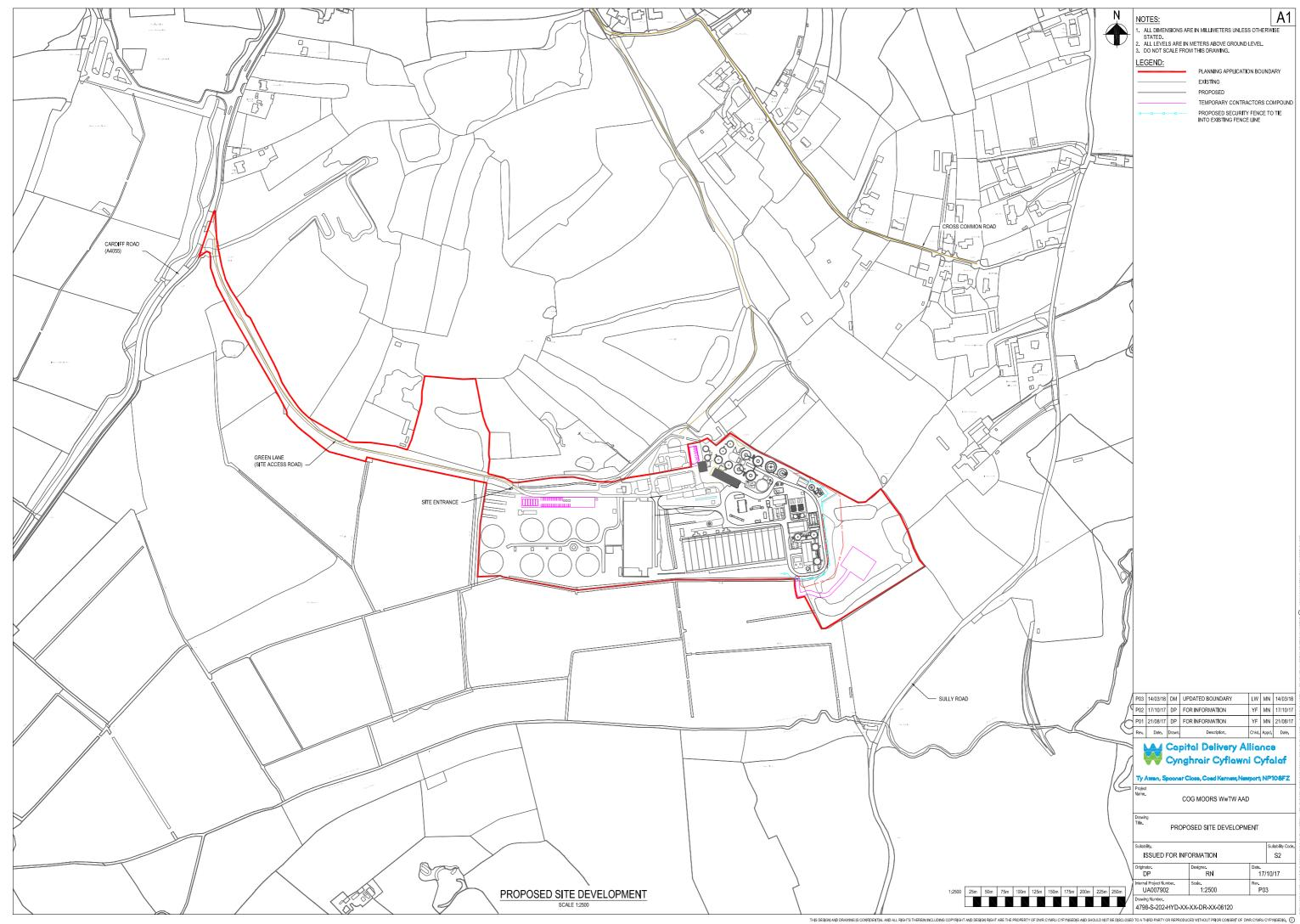
DRAWINGS

Drawing 4798-S-202-HYD-XX-XX-DR-NX-08023 (Rev 02) - Phase 1 Habitat plan - Cog Moors SINC

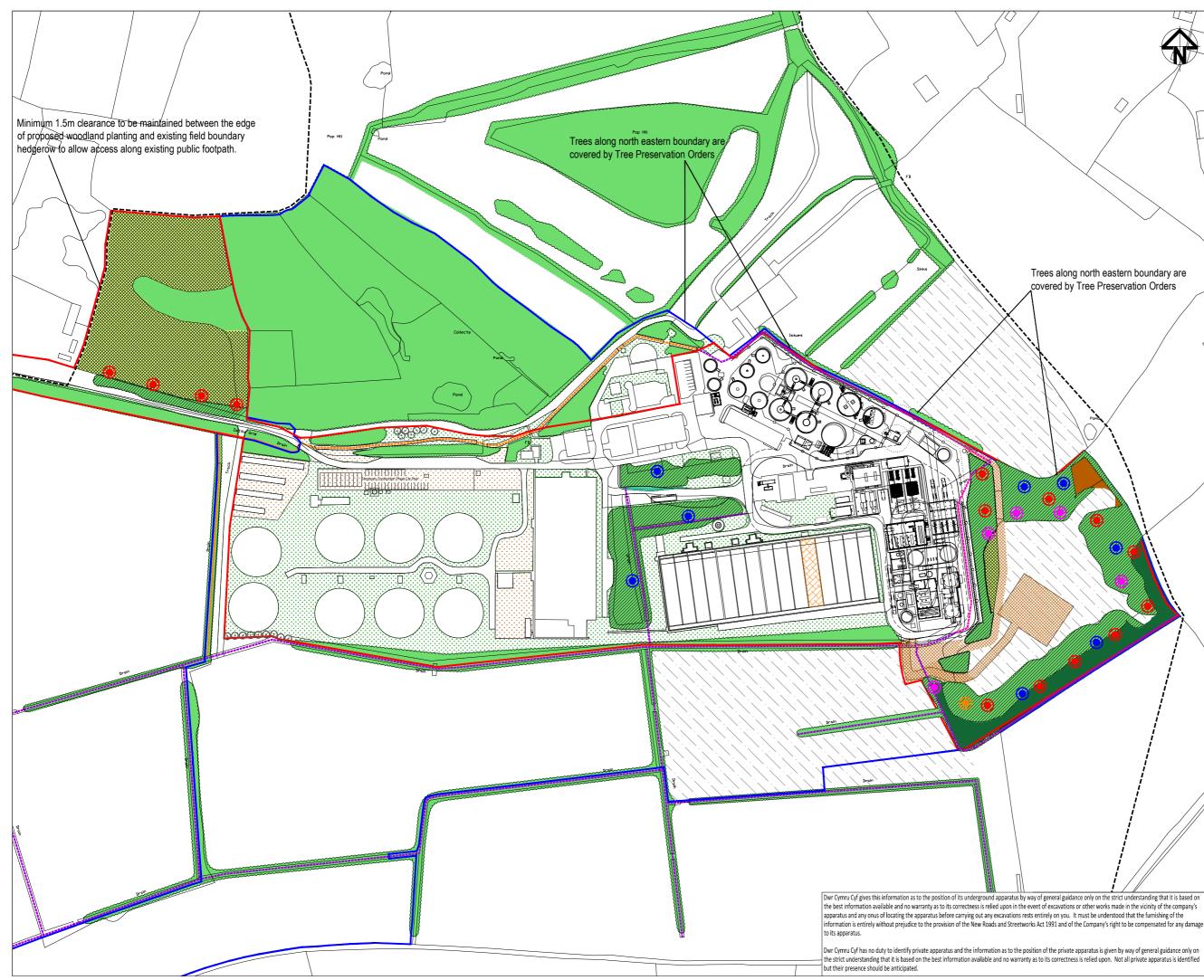


THIS DESIGN AND DRAWING IS CONFIDENTIAL AND ALL RIGHTS THEREIN INCLUDING COPYRIGHT AND DESIGN RIGHT ARE THE PROPERTY OF DWR CYMRU CYFYNGEDIG AND SHOULD NOT BE DISCLOSED TO A THIRD PARTY OR REPRODUCED WITHOUT PRIOR CONSENT OF DWR CYMRU CYFYNGEDIG ®

Drawing 4798-S-202-HYD-XX-XX-DR-XX-06120 (P03) - Proposed Site Development



Drawing 4798-S-202-HYD-XX-XX-DR-NX-06127 (P06) – Landscape Mitigation Plan



ų.	LE	GEND:							A1
			anni	ina A	oplication	Roundary		L	/ \
				•		ship Boundar	y		
		P	ublic	: Rigl	hts of Way				
X			ite of	f Imp	ortance fo	r Nature Con	serva	ation	(SINC)
	•:•:	E	xistir	na Ar	menity Gra	ISS			
~ / \	<u> </u>			•					
	<u>د</u>		astin	ng ir	ee and shr	rub planting			
	U	E E	xistir	ng Tr	ree planting	g to be mana	ged f	or bio	odiversity
						be managed	l as		
					ich Grassla				
\angle		∠s	INC	Gras	ssland Mar	nagement Are	a		
$\langle \$		Pi	ropo	sed	Amenity G	rassland			
	\otimes	PI	ropo	sed	Species Ri	ich Grassland	I		
	\otimes	PI	ropo	sed	Woodland	Belt Planting			
\sim		~~~~~				0			
~ \	<u> </u>	la	all Ri	uder	al				
		D	ense	e Scr	ub				
		O ₽	ropo	osed	Individual	Tree Planting	1		
with a sector in the surder states						l for Wildlife			
orth eastern boundary are ee Preservation Orders				Vest	•				
		×			DUX				
	'	×	at B						
		🥑 н	liber	nacu	ilum to be	created			
		e			e Nest Box				
				-	phemeral I	Ditch			
					ry Ditch	Ditab			
		F	· -		Drainage I	Outline			
		in Name			non Name Forestry Tra	Specification	9	% in M	ix
X /						1+1 Forestry			
Pond		ylus avellan		Hazel		transplant; Bar root; 1.5m spac			4%
J \		ercus robur pinus betulu		Pedur Hornb		As above. As above.			4% i%
		taegus nogyna	ŀ	Hawth	horn	As above.		6	1%
		inus avium ustrum vulga			Cherry Privet	As above. As above.	_		% %
i i	Ma	lus sylvestris r campestre	5 (Crab A	Apple Maple	As above. As above.			%
	Vib	urnum lanta	na \	Wayfa	aring-Tree	As above.	_	4	% %
	Cor	bus aucupar nus sanguin		Rowa Dogw	ood	As above. As above.			1%
		iicera iclymenum	ŀ	Hone	ysuckie	2L Pot; 1.5m spacing.		2	%
	Fra	ngula alnus	4	Alder		1+1 Forestry transplant; Bar	e	2	%
	Rha	amnus	_			root; 1.5m spac	ing.		
		hartica onymus	-	Buckt		As above.	_		:%
	eur	opaea nus padus	_	Spind	le herry	As above. As above.	_		%
					incity.				
	San	nbucus nigra	E	Elder		As above.		-	:%
	llex	aquifolium	ŀ	Holly		2L Pot; 1.5m spacing.		1	%
j\		dera helix		lvy		2L Pot; 1.5m spacing.		1	%
	Ind	ividual Tree:				2x, 3 Breaks,Ft	nd,		\neg
	Que	ercus robur	F	Pedur		BR, 1.5-1.75m. spacing		4	0%
/ i	Aln	us glutinosa	1	Alder		As above.		3	0%
İ	Pru	nus avium		Wild	Cherry	2x, 5 Breaks,Ftl BR, 1.5-1.75m.		3	0%
!	Ľ					spacing			
į	P06	13.03.18	DM	-	DATED BOL		LF	LW	13.03.18
İ	P05 P04	12.02.18 31.01.11	DM DM	+	IRD ISSUE	S MOVED	LF LF	LW	12.02.18 31.01.11
ĺ	P04	19.12.17	RG	+	COND ISSUE	c	LF SF	LW	19.12.17
/	P02	25.10.17	RG	+	COND ISSU		SF	LW	25.10.17
<i>!</i>	P01	27.07.17	RG	FIR	ST ISSUE		SF	LW	21.06.17
İ	Rev.	Date.	Drawr	n.	Descri	ption.	Chkd.	Appd.	Date.
! /			201	pit	al De l	ivery Al	lia	nce	
		VV () Yr	ngł	nrair C	Cyflawn	i C	yfc	laf
I ///	ТУ	Awen, Spi	bood	r Cl	cee, Coed	Kernew, New	port	NP	OBFZ
! ///	Projec	ż							
///	- verme			CO(G MOORS	WwTW AAD			
<i>i ///</i>	Drawi	ng			FIGUF	RE 10			
<u>! / //</u>	Title.		LA	NDS		TIGATION PL	AN		
nly on the strict understanding that it is based on her works made in the vicinity of the company's	Suitat	pility.						Su	tability Code.
t be understood that the furnishing of the		NFORMAT	TION						S2
ompany's right to be compensated for any damage	Origin F	ator. R.G.			Designer. S.F.		Date.	21.06	.17
ratus is given by way of general guidance only on	Internal Project Number. UA007902		er.		Scale. 1:1250@A1		Rev. P06		
	. `					-		-	

wing Nurr THIS DESIGN AND DRAWING IS COMPEDITIVE, AND ALL NIGHTS THEREIN NICLUDING COPPRIDAT AND DESIGN NIGHT ARE THE PROPERTY OF DWR CYMINU CYFYNGEDIG AND SHOLD NOT BE DISCLOSED TO A THRID PARTY OR REPRODUCED WITHOUT PRIOR CONSENT OF DWR CYMINU CYFYNGEDIG.

4798-S-202-HYD-XX-XX-DR-NX-06127

APPENDICES

Appendix A – Plant species list

Plant Species	Latin		
Broadleaved Plantation Woodland			
Ash	Fraxinus excelsior		
Silver Birch	Betula pendula		
Grey Willow	Salix cinerea		
Oak	<i>Quercus</i> sp.		
Field Maple	Acer campestre		
Hazel	Corylus avellana		
Hart's-tongue	Asplenium scolopendrium		
Ground-ivy	Glechoma hederacea		
Common Nettle	Urtica dioica		
Creeping Thistle	Cirsium arvense		
Herb-Robert	Geranium robertianum		
Wild Teasel	Dipsacus fullonum		
White Clover	Trifolium repens		
Broad-leaved Dock	Rumex obtusifolius		
Common Reed	Phragmites australis		
Hogweed	Heracleum sphondylium		
Bramble	Rubus fruticosus agg.		
Scrub			
Hawthorn	Crataegus monogyna		
Dog-rose	Rosa canina		
Neutral Grassland			
Hoary Ragwort	Senecio erucifolius		
Tufted Vetch	Vicia cracca		
Soft-brome	Bromus hordeaceus		

Plant Species	Latin
Smooth Tare	Vicia tetrasperma
Common Reed	Phragmites australis
Red Bartsia	Odontites vernus
Oxeye Daisy	Leucanthemum vulgare
Lesser Quaking-grass	Briza minor
Yellow Oat-grass	Trisetum flavescens
Creeping Bent	Agrostis stolonifera
Common Fleabane	Pulicaria dysenterica
Grass Vetchling	Lathyrus nissolia
Bristly Oxtongue	Picris echioides
Greater Bird's-foot-trefoil	Lotus pedunculatus
Common Spotted-orchid	Dactylorhiza fuchsii
Lesser Pond-sedge	Carex acutiformis
Yorkshire-fog	Holcus lanatus
Sweet Vernal-grass	Anthoxanthum odoratum
Common Vetch	Vicia sativa subsp. segetalis
Common Bird's-foot-trefoil	Lotus corniculatus
White Clover	Trifolium repens
Red Clover	Trifolium pratense
Cut-leaved Crane's-bill	Geranium dissectum
Meadow Vetchling	Lathyrus pratensis
Cock's-foot	Dactylis glomerata
Rough Meadow-grass	Poa trivialis
Southern Marsh-orchid	Dactylorhiza praetermissa
Red Fescue	Festuca rubra
Ribwort Plantain	Plantago lanceolata
Meadow Buttercup	Ranunculus acris

Plant Species	Latin
Curled Dock	Rumex crispus
Redshank	Persicaria maculosa
Agrimony	Agrimonia eupatoria
Meadowsweet	Filipendula ulmaria
Meadow Foxtail	Alopecurus pratensis
Field Horsetail	Equisetum arvense
Hogweed	Heracleum sphondylium
False Oat grass	Arrhenatherum elatius
Creeping Cinquefoil	Potentilla reptans
Field Wood-rush	Luzula campestris
Meadow Fescue	Festuca pratensis
Common Knapweed	Centaurea nigra
Bugle	Ajuga reptans
Germander Speedwell	Veronica chamaedrys
Silverweed	Argentina anserina
Ragged-Robin	Lychnis flos-cuculi
Great Willowherb	Epilobium hirsutum
Soft-rush	Juncus effusus
Hard-rush	Juncus inflexus
Tall Ruderal	
Common Nettle	Urtica dioica
Wild Teasel	Dipsacus fullonum
Common Reed	Phragmites australis
Rosebay Willowherb	Chamerion angustifolium

Appendix B - Target Notes

Target Note


Photograph




Target Note 1 – Himalayan Balsam found scattered throughout the broad-leaved plantation woodland

Appendix C - Photographic Record

Habitat	Photograph
Broadleaved Plantation Woodland	
Species-rich semi-improved grassland	





Arcadis Consulting (UK) Limited

Arcadis Cymru House St Mellons Business Park Fortran Road Cardiff CF3 0EY United Kingdom

T: +44 (0)29 2079 9275

arcadis.com