

COG MOORS WWTW – PROPOSED ADVANCED ANAEROBIC DIGESTION (AAD) PLANT

Dormouse Survey Report

MARCH 2018







CONTACTS

LUCY FAY Principal Ecologist

m +44 (0) 7894 481 039 e lucy.fay@arcadis.com Arcadis. Arcadis Cymru House St Mellons Business Park Fortran Road Cardiff CF3 0EY United Kingdom

Arcadis Consulting (UK) Limited is a private limited company registered in England & Wales (registered number 02212959). Registered office at Arcadis House, 34 York Way, London, N1 9AB, UK. Part of the Arcadis Group of Companies along with other entities in the UK.

COG MOORS WWTW – PROPOSED ADVANCED ANAEROBIC DIGESTION (AAD) PLANT

Dormouse Survey Report

Author	Porscha Thompson
Checker	Lucy Fay
Approver	Sarah Simons
Report No	4798-S-202-HYD-XX-XX-RP-NX-10403
Date	MARCH 2018

VERSION CONTROL

Version	Date	Author	Changes
1	August 2017	Porscha Thompson	Issue of interim survey report for pre-application
2	November 2017	Porscha Thompson and Julie Player	Updated to include results of September – November 2017 surveys. SKW reviewed
3	November 2017	Lucy Fay	Updated to include comments following Collins Environmental Consultancy review
4	March 2018	Lucy Fay	Red line boundary and compensatory habitat details updated

This report dated 28 March 2018 has been prepared for Dwr Cymru Welsh Water (the "Client") in accordance with the terms and conditions of appointment dated 01 July 2014 (the "Appointment") between the Client and **Arcadis Consulting (UK) Limited** ("Arcadis") for the purposes specified in the Appointment. For avoidance of doubt, no other person(s) may use or rely upon this report or its contents, and Arcadis accepts no responsibility for any such use or reliance thereon by any other third party.

CONTENTS

NON-TECHNICAL SUMMARY

SUMMARY

1	INTRODUCTION AND AIMS1
2	BACKGROUND INFORMATION AND PROPOSED DEVELOPMENT
3	LEGISLATION
4	METHODOLOGY
5	SURVEY CONSTRAINTS
6	RESULTS
7	DISCUSSION
8	CONCLUSIONS
9	MITIGATION AND ENHANCEMENT
10	REFERENCES
Drawin	ngs
Drawin	g 4798-S-202-HYD-XX-XX-DR-NX-08021 (Rev 02) - Dormouse nest tube location plan
Drawin	g 4798-S-202-HYD-XX-XX-DR-XX-06120 (P03) – Proposed Site Development
Drawin	g 4798-S-202-MMB-06-LP-N1-G1-01001 - Phase 1 Habitat Map (existing WwTW)

Drawing 4798-S-202-HYD-XX-XX-DR-NX-00005 (Rev P02) – Cog Moors WwTW Phase 1 Habitat Survey

Drawing 4798-S-202-HYD-XX-XX-DR-NX-06127 (P06) - Landscape Mitigation Plan

COG MOORS WWTW - Proposed Advanced Anaerobic Digestion (AAD) Plant

Non-technical Summary

Surveys were undertaken to determine the presence/likely absence of dormice within the footprint of the proposed Development at Cog Moors Wastewater Treatment Works.

The surveys found one dormouse nest and small numbers of wood mice. The results suggest the site supports a small population of dormice.

As dormice have been found on site, a development licence from Natural Resources Wales is required before any vegetation clearance can take place. Vegetation clearance will be undertaken in a sensitive manner and at an appropriate time of year so as not to disturb or harm dormice. Landscaping has been designed to maintain and enhance habitat quality and connectivity to minimise impacts on dormice.

Summary

This report presents the results of dormouse surveys associated with the proposed Advanced Anaerobic Digestion (AAD) plant at Cog Moors Wastewater Treatment Works (WwTW) undertaken by Arcadis Consulting (UK) Ltd on behalf of Dŵr Cymru Welsh Water.

The proposed AAD plant comprises a number of new process and storage tanks and buildings, together with the demolition of, and modifications to, some existing items of plant, equipment and infrastructure.

The aims of the study were to confirm the presence, or likely absence, of dormouse (*Muscardinus avellanarius*) within the site in order to identify any potential constraints to the proposed Development and to provide recommendations for appropriate mitigation.

Phase 1 surveys undertaken in 2006 by Cresswell Associates concluded it was unlikely dormice would be present due to sub-optimal habitat quality and absence of dormouse records in the vicinity. A Preliminary Ecological Appraisal undertaken in October 2016 by Mott McDonald Bentley found no records of dormouse within 2 km of the site; but the site was found to contain suitable habitat to support this species. A Preliminary Ecological Appraisal report (dated March 2018) produced by Arcadis Consulting (UK) Ltd found a record of dormice at St Cyres, Dinas Powys,1 km north of the proposed Development site in June 2015. The habitat within the proposed Development site was considered sub-optimal for dormice due to a lack of understorey within the woodlands and limited range of food species. However, the site is connected via woodland and hedgerows to the record of dormouse identified in 2015 and it was considered possible that the proposed Development site could support dormice.

One hundred and one dormouse nest tubes were deployed in areas within Cog Moors WwTW and adjacent woodland affected by the proposed Development in suitable habitat for dormice based on results of the Preliminary Ecological Appraisals. Checks were carried out monthly between April and November in accordance with The Dormouse Conservation Handbook.

A single dormouse nest was identified during the October and November visits within an area of broadleaved plantation woodland, in the eastern area of the site.

Results confirm that the site supports a low population of dormice and as the habitats on site are also connected to a known dormouse record, mitigation and enhancement measures have been recommended to minimise impacts to dormice. This includes:

- Obtain a dormouse mitigation licence to carry out vegetation clearance within the proposed Development site boundary.
- Provision of 14 dormouse nest boxes.
- In areas that support dormice (trees, hedgerow and scrub) the vegetation clearance will be required to be undertaken at an appropriate time of year, following a sensitive clearance methodology and under the supervision of an ecologist.
- Planting of replacement species-rich habitats and improved management of retained woodland/hedgerows
 will compensate for the loss of habitat during the construction phase and provide an overall net gain in the
 area of habitat suitable for dormice and enhance the quality of retained habitat. In addition to translocation
 of stools/root balls, a range of shrub/tree species would be planted to provide food throughout the year.
 The planting of replacement vegetation has been designed to strengthen the connectivity already found
 within the site.
- Protective fencing would be installed around retained trees and hedgerows.

1 Introduction and aims

This report presents the results of dormouse (*Muscardinus avellanarius*) surveys associated with the proposed Advanced Anaerobic Digestion (AAD) plant at Cog Moors Wastewater Treatment Works (WwTW), undertaken by Arcadis Consulting (UK) Ltd on behalf of Dŵr Cymru Welsh Water.

The aims of the study were to confirm the presence, or likely absence of dormouse within the site in order to identify any potential constraints to the proposed Development and to provide recommendations for appropriate mitigation.

2 Background information and proposed development

2.1 Site Location

The site is located in the Vale of Glamorgan south of Dinas Powys at grid reference ST 16327 69571 (see Drawing 4798-S-202-HYD-XX-XX-DR-NX-08021 (Rev 02) for the location and survey boundary).

Cog Moors WwTW is situated to the east of the A4055 Cardiff Road, approximately 2km east of Barry and 1km south of Dinas Powys.

The site contains both concrete and steel process tanks, together with a series of process and control buildings and associated items of plant and equipment.

Vehicular and pedestrian access to the site is gained via a private road (Green Lane), which runs in a south easterly direction from its junction with the A4055.

The WwTW site is located within a low lying landscape, characterised by flat fields separated by ditches. The land rises steeply to the north of the WwTW site (Pop Hill) and is intermittently wooded.

The nearest residential properties to the WwTW site are located at Downs Farm and Brook Cottage, approximately 230m and 290m to the east, respectively. Other residential properties are located at distances of more than 0.5km, on Ashby Road to the south, along Cross Common Road to the north east and along Sully Road and Cog Road to the east and south, respectively.

The WwTW is well screened in the surrounding landscape, and from most of the surrounding roads and properties, by the localised topography and by existing hedgerows and trees. The only significant views of the WwTW are from nearby public footpaths.

The land use within the immediate surrounding area is predominately agricultural with a residential estate to the north-east.

2.2 Proposed Development

The proposed AAD plant comprises a number of new process and storage tanks and buildings, together with the demolition of and modifications to some existing items of plant and equipment.

The proposed Development is shown on Drawing 4798-S-202-HYD-XX-XX-DR-XX-06120 (P03).

The proposed development would provide for:

- Additional digestion capacity;
- Conditioning of the sludge generated on the site (dewatering and removal of contaminating rags and plastic);
- Reception facilities for sludge imported to the site from satellite WwTWs;
- Blending of the indigenous sludge and imported sludge;
- A thermal hydrolysis plant (THP), which uses steam to increase the temperature and pressure in a reaction vessel to pre-treat the sludge;
- Boilers to generate the steam for thermal hydrolysis;
- A siloxane plant to remove contaminants from the biogas generated;

- A combined heat and power (CHP) plant to generate useable heat and electricity, which can be used on site, exported to the grid, or both;
- A UV plant to treat some of the final effluent water from the WwTW, to provide better quality process water, for the sludge downstream of thermal hydrolysis;
- Tanks to hold sludge and liquor, resulting from the thickening and dewatering processes;
- A cake storage silo;
- Odour control equipment;
- New internal site access roads and drainage;
- Site clearance and earthworks and new fencing;
- New MCC equipment and control kiosks; and
- Appropriate mitigation planting and ecological mitigation measures.

The proposed development will not involve the use of any hazardous substances in notifiable quantities.

The proposed AAD plant will operate in conjunction with the existing sewage sludge treatment facilities and is located, therefore, on the eastern side of the existing Cog Moors WwTW, adjacent to the existing sewage sludge treatment infrastructure.

Part of the proposed AAD plant would be located within the existing operational area of the WwTW. The balance of the proposed development would be sited immediately to the east of the existing operational area, on an area of woodland, scrub and ruderal vegetation. This area immediately adjacent to the existing WwTW (Cog Moors Site of Importance for Nature Conservation (SINC)) is designated for its series of species-rich rush pastures.

Temporary construction compounds would be sited on an area of mown grassland, immediately adjacent to the existing final settlement tanks, and on an area of grassland within Cog Moors SINC to the east of the proposed AAD plant.

Vehicular access to the proposed development would continue to be gained from the A4055 via Green Lane.

In addition, an upgrade to the electricity connection will be required.

2.3 Background Information

A Phase 1 habitat survey of Cog Moors SINC undertaken in 2006 by Cresswell Associates at Cog Moors WwTW (Ref 1) found that although the site contained species-rich hedgerows that could potentially be suitable for dormice, it was considered unlikely that dormice would be using the adjacent hedgerows outside of the existing WwTW due to their gappy nature and the small areas of woodland present, combined with no records of dormice in the vicinity.

A Preliminary Ecological Appraisal of the site was undertaken in October 2016 by Mott McDonald Bentley (Ref 2) including a desk study which was undertaken in order to identify any existing ecological information relating to the proposed Development site and its surroundings. The South East Wales Biological Recording Centre (SEWBReC) were consulted to obtain any records of protected species or species of conservation concern within 2 km of the proposed Development site. Their desk study found no records of dormouse within 2 km of the site. No dormice or evidence of dormice were recorded on site. The site was found to contain suitable habitat to support this species in both semi-natural broadleaved woodland and broadleaved plantation woodland which contain species including Hazel (*Corylus avellana*), Pedunculate Oak (*Quercus robur*), Bramble (*Rubus fruticosus* agg.), Ash (*Fraxinus* excelsior), Hornbeam (*Carpinus* betulus), Silver Birch (*Betula pendula*) and Hawthorn (*Crataegus monogyna*) (Drawings 4798-S-202-MMB-06-LP-N1-G1-01001 and 4798-S-202-HYD-XX-XX-DR-NX-00005 (Rev P02)).

A Preliminary Ecological Appraisal report (dated March 2018) was produced by Arcadis Consulting (UK) Ltd (Ref 3). The desk study found dormice to be present at St Cyres, Dinas Powys, 1 km north of the proposed Development site in June 2015. The habitat within the proposed Development site was considered sub-optimal for dormice due to a lack of understorey within the woodlands and limited range of food species (Hazel, oak,

Bramble and Hawthorn). At the time of the survey (November 2016), very little of the Hazel (a key food species for dormice prior to hibernation) was found to have evidence of fruiting. However, the site is connected via woodland and hedgerows to the record of dormouse identified in 2015 and it was considered possible that the proposed Development site could support dormice.

3 Legislation

The legislative protection afforded to dormice and relevant local policy is summarised in Table 1 below:

Table 1: Legislative protection for dormice

Legislation	Offence
Conservation of Habitats and Species Regulations 2017(Ref 4)	 The dormouse is a fully protected species under UK and European Law. Under the Conservation of Habitats and Species Regulations 2017, it is an offence to: deliberately capture, injure or kill any wild dormouse; deliberately disturb wild dormice; and damage or destroy a breeding site or resting place of dormice. Disturbance is defined as that which is likely: to impair their ability – to survive, to breed or reproduce, or to rear or nurture their young, or in the case of animals of a hibernating or migratory species, to hibernate or migrate; or 2. to affect significantly the local distribution or abundance of the species to which they belong.
Wildlife and Countryside Act 1981 (as amended) (Ref 5).	 Under the Wildlife and Countryside Act 1981(as amended) it is an offence to: intentionally or recklessly disturb any dormouse while it is occupying a structure or place which it uses for shelter or protection; intentionally or recklessly obstructs access to any structure or place used by a dormouse for shelter or protection; and sell, offer or expose for sale any dormouse.
Environment (Wales) Act 2016 (Ref 6)	Section 7 of the Environment (Wales) Act 2016 lists the living organisms of principal importance for the purpose of maintaining and enhancing biodiversity in relation to Wales. Dormice are included in this list. Section 6 of the Environment (Wales) Act 2016 places a duty on all public authorities (including statutory undertakers) to "seek to maintain and enhance biodiversity" and to "promote the resilience of ecosystems".
Vale of Glamorgan Local Biodiversity Action Plan (LBAP) (Ref 7)	 Dormice are a Vale of Glamorgan LBAP species and are considered to be rare within the Vale of Glamorgan. The overall objective of the Vale of Glamorgan LBAP is to conserve and enhance the biodiversity of the Vale by: Protecting all habitats and species important at a local as well as national or international level for nature conservation; Promoting optimum management for these sites; Where appropriate, improving degraded habitats or creating new habitats; and Creating a healthy environment in which the commoner species can thrive; Creating public awareness of local biodiversity through education and information to all sectors.

Legislation	Offence
	The LBAP also has objectives to protect the current populations of dormice and employ woodland management practices which maintain a shrub layer suitable for dormice (e.g. coppicing).
Vale of Glamorgan Local Development Plan 2011-2026 (Ref 8)	Policy MG21 of the Local Development Plan states that:
	"Development proposals likely to have an adverse impact on Priority species will only be permitted where it can be demonstrated that:
	1. The need for the development clearly outweighs the nature conservation value of the site;
(2. Adverse impacts on nature conservation and geological features can be avoided:
	3. Appropriate and proportionate mitigation and compensation measures can be provided: and
	4. The development conserves and where possible enhances biodiversity interests."

4 Methodology

Dormouse surveys were undertaken in accordance with the guidance provided in The Dormouse Conservation Handbook (Ref 9).

The survey method used was a 'dormouse nest-tube survey', whereby specially constructed artificial nesting tubes were fastened underneath horizontal branches in areas of suitable habitat using garden wire and were left in place over a period of several months. When present, dormice often find and make nests in these tubes and their presence can then be detected by means of periodic monitoring to find actual animals or nests, both of which are distinctive.

The standard survey methodology requires the deployment of at least 50 nest tubes and uses an index of probability to calculate a survey effort score. Nest tubes are most frequently occupied in May, August and September and so these months score the highest.

One hundred and one dormouse tubes were deployed on the 8th March 2017 in areas identified within the Preliminary Ecological Appraisal (Ref 3) as suitable dormouse habitat. These locations can be found on Drawing 4798-S-202-HYD-XX-XX-DR-NX-08021 (Rev 02).

Nest tube checks were carried out monthly on dates detailed in Table 2 below. Each survey was carried out by one licenced surveyor and an assistant.

COG MOORS WWTW – Proposed Advanced Anaerobic Digestion (AAD) Plant

Table 2: Dormouse survey dates

Visit Number	Date	Surveyors
1	27 th April 2017	Julie Player (Licence number 75746:OTH:SA:2017) Porscha Thompson
2	30 th May 2017	Lucy Fay (Licence number 74024:OTH:SA:2016) Alex Ellis
3	26 th June 2017	Julie Player Alex Ellis
4	26 th July 2017	Julie Player Mike Bailey
5	30 th August 2017	Julie Player Kailey O'Brien
6	21 st September 2017	Sian Carr (Licence number 75765a:OTH:SA:2017) Kailey O'Brien
7	23 rd October 2017	Sian Carr Kailey O'Brien
8	13 th November 2017	Sian Carr Kailey O'Brien

The search effort scores of the surveys are detailed in the table below (Table 3). English Nature guidelines state that "assumed absence should not be based on a search effort score of less than 20" (Ref 9).

COG MOORS WWTW - Proposed Advanced Anaerobic Digestion (AAD) Plant

Table 3: Index of probability survey effort score

Month	Search effort score (based on 50 nest tubes) (taken from the Dormouse Conservation Handbook (Ref 9)
April	1
May	4
June	2
July	2
August	5
September	7
October	2
November	2
Total Score	25

5 Survey Constraints

It was not possible to carry out a nut search during winter 2016/2017 due to a lack of nuts.

On the initial five surveys up to 13 of the nest tubes could not be located due the nest tubes becoming hidden by dense scrub vegetation. This is not considered to affect the validity of the survey as large number of tubes were checked (i.e. more than the minimum 50 tubes required to achieve the search effort scores detailed in Table 3).

Trees/hedgerows along Green Lane were not surveyed due to access restrictions. This is not considered to impact the results of the surveys as no works are proposed along Green Lane.

6 Results

A dormouse nest was found in broadleaved plantation woodland in nest tube number 2 during the October 2017 survey (see Photograph 1 below). Although the nest was only partially constructed the nest was characteristic of dormice (being woven from stripped bark).



Photograph 1: Dormouse nest found in nest tube 2 (October 2017)

COG MOORS WWTW - Proposed Advanced Anaerobic Digestion (AAD) Plant

During the November 2017 survey, the nest was found to still be incomplete (Photograph 2 below).



Photograph 2: Dormouse nest found in nest tube 2 (November 2017)

Wood mice and/or nests were found in nest tubes within Area 1 (nest tubes 4, 31, 36, 47, 48 and 91), Area 2 (nest tube 8, 17, 51), Area 3 (nest tube 11, 26 and 99), Area 4 (nest tubes 2, 3, 6, 24, 26, 27, 52, 69 and 92), Area 5 (nest tubes 4, 7, 38 and 40) and Area 6 (nest tubes 18 and 46) (see Drawing 4798-S-202-HYD-XX-XX-DR-NX-08021 (Rev 02)).

7 Discussion

The desk study identified a record of dormice 1 km north of the proposed Development site in June 2015. The proposed Development site is connected via woodland and hedgerows to this record.

The Preliminary Ecological Appraisal carried out by Arcadis (UK) Ltd (Ref 3) assessed the habitat within the existing WwTW and adjacent Cog Moors SINC as sub-optimal to support dormice. However, due to the connectivity of the site to the known dormouse record, it was considered that a low population of dormice may be present.

Being sub-optimal habitat, and with the presence of a single nest found relatively late in the survey season, it is considered that dormice are present at low density, but that the site does not form part of a core dormouse territory.

A total of 0.56 ha of broadleaved plantation woodland, 0.37 ha semi-natural broadleaved woodland and 0.09 ha of dense scrub will be lost as part of the proposed works. Without mitigation this will result in a narrowing of the potential dispersal corridor which extends north to south across the SINC and severing of the dispersal corridor which extends east to west across the existing WwTW. There is also the risk that during these works, dormice may be disturbed and/or killed or injured. Due to the presence of dormice on site, the removal of vegetation will require a development licence from Natural Resources Wales.

In order to reduce the potential impacts to dormice, targeted mitigation is proposed.

8 Conclusions

One dormouse nest was found within an area of woodland during the October and November 2017 surveys, suggesting the site supports a low population of dormice. Due to the presence of dormice on site and connectivity of the site to known dormouse records, proposals for mitigation have been provided below.

9 Mitigation and Enhancement

9.1 Mitigation

Based on the presence of a low population of dormice, the following mitigation is recommended:

• A dormouse mitigation licence will be required in order to carry out vegetation clearance within the proposed Development site boundary. A mitigation licence can only be applied for once planning permission has been granted. Once received, Natural Resources Wales (NRW) can take at least 6 weeks to process the application.

- Fourteen dormouse nest boxes will be provided in retained habitat in advance of vegetation clearance. These will provide alternative nesting habitat for dormice, outside of the works area, and would be monitored during and post-construction in accordance with the licence to determine the success of the mitigation. Nest box locations are shown on Drawing 4798-S-202-HYD-XX-XX-DR-NX-06127 (P06).
- Planting of replacement species-rich habitats and improved management of retained habitats in accordance with a Habitat Management Plan (Ref 10) will be provided to compensate for the loss of habitat during the construction phase. As part of the Biodiversity Strategy a total of 1.22 ha of broadleaved woodland will be created and a further 1.39 ha of retained woodland will undergo improved management to improve its quality (Ref 11). The majority of the planting (1.17 ha) will be provided within a field immediately north-west of the existing WwTW which will be accessible to dormice via existing connectivity around the WwTW. The remaining 0.05 ha will be provided within Cog Moors SINC to supplement retained woodland and maintain good connectivity around Cog Moors SINC while planting of individual trees along the boundary of the existing WwTW will bridge gaps in connectivity to ensure a green corridor around the perimeter of the WwTW. The landscaping proposals are shown on Drawing 4798-S-202-HYD-XX-XX-DR-NX-06127 (P06). All planting / landscaping has been designed in consultation with the Vale of Glamorgan ecologist and NRW with the aim of minimising habitat fragmentation and ensuring a net gain in the area of suitable habitat.
- Planting within the field will utilise stools/root balls translocated from woodland removed from Cog Moors SINC (where possible) to aid establishment of new woodland habitat using native, locally sourced species. This would be supplemented with a range of different shrub/tree species to provide food throughout the year, ideally sourced and grown local to the proposed Development site. Suitable species include Hazel for its nuts and ability to support insect species and oak which is an important source of insect food (Bright *et al.*, 2006). A diversity of other species to offer flowers, insects and fruits at different times e.g. Holly (*llex aquifolium*), Alder (*Alnus glutinosa*), Wild Cherry (*Prunus avium*) and Silver Birch will also be used.
- Vegetation clearance will be carried out under ecologist supervision and in a careful and sensitive manner. Based on the current programme this is most likely to take place in September and October 2018 using a 'persuasion' methodology detailed below to minimise the risk of killing and/or injury to dormice and allowing root balls to be excavated and transplanted at an appropriate time of year to maximise the chance of successful establishment within the compensation area. The exact method and timing of the works will be reviewed following receipt of planning permission and detailed within the licence application.

Summary of persuasion method:

The vegetation clearance will be undertaken in sections working from the centre of the existing WwTW towards retained habitat with the amount that can be cleared each day restricted to allow dormice time to disperse into adjacent retained habitat of their own accord. Removal of trees will be undertaken using a tracked excavator fitted with tree shears. This will allow the trees (up to approximately 350 mm diameter) to be removed efficiently with a single cut and lifted out of the working area in a controlled manner with no risk of damage/disturbance to adjacent trees or the ground. This is preferable to other felling methods (e.g. directional felling) which may cause damage/disturbance to adjacent trees and/or the ground and would require significant manual labour time on site.

The excavator would initially work to clear a dedicated haul route (approximately 4 m wide) which would be cleared to a height of 30 cm. After at least 24 hours (to allow time for reptiles/amphibians to disperse (Ref 12)), the roots/stools would be excavated and translocated to the habitat creation area. From this haul route, the excavator would be able to access the remaining areas of woodland to be cleared using the method described above (e.g. cut to 30 cm and translocate roots after at least 24 hours).

Any trees too large for the tree shears would be section-felled with sections carefully lowered to the ground (where practical this would be to an area which has already been cleared). Areas of scrub will be removed using hand tools (e.g. chain saw/brush cutter) only.

If an empty dormouse nest is found, it will be removed by the ecologist and placed in a bag/box for removal out of the works footprint to avoid any confusion that may otherwise result from an empty dormouse nest being discarded.

If a dormouse nest containing a lone male or female dormouse is found, the nest will be carefully moved to a dormouse next box located within 100 m of the nest's original location.

If a dormouse nest containing a nursing female dormouse with young is found, the nest will be left in-situ and an exclusion zone of at least 30 m radius from the nest will be established. No further vegetation clearance will take place within the exclusion zone until the female and young have left the nest. The ecologist will ensure that an appropriate amount of suitable dormouse habitat is present within the exclusion zone to provide for the foraging requirements of the nursing female. Clearance of the vegetation within the exclusion zone will only take place once the ecologist has confirmed the dormice have left the nest.

• Protective fencing would be installed around retained trees (distance of fencing from trunk = 12x trunk diameter when measured at 1.5 m above ground level) and hedgerows (at least at maximum canopy/branch distance) in accordance with the Arboricultural Impact Assessment (Ref 13).

9.2 Toolbox Talk

All contractors would be provided with a toolbox talk prior to construction works commencing on site. The toolbox talk would cover the presence of dormice, identification, mitigation and action to be taken in the event of discovering a dormouse or dormouse nest.

10 References

Ref 1: Cresswell Associates (2006). Proposed Extension of Cog Moors WWTW, Vale of Glamorgan: Supplementary Report to the Ecological Impact Assessment

Ref 2: Mott MacDonald Bentley (2016) Cog Moors WwTW South Sludge Strategy - Preliminary Ecological Appraisal (P02).

Ref 3: Arcadis Consulting (UK) Ltd (2018). Cog Moors WwTW - Proposed Advanced Anaerobic Digestion (AAD) Plant. Addendum Preliminary Ecological Appraisal (Rev 5) (Report number 4798-S-202-HYD-XX-XX-RP-NX-10406).

Ref 4: Conservation of Habitats and Species Regulations 2017.

Ref 5: Wildlife and Countryside Act 1981 (as amended). HMSO.

Ref 6: Environment (Wales) Act 2016. HMSO.

Ref 7: Vale of Glamorgan Council (2002). Vale of Glamorgan Local Biodiversity Action Plan.

Ref 8: Vale of Glamorgan Council (2017). Vale of Glamorgan Local Development Plan 2011-2026. Written Statement.

Ref 9: Bright, P., Morris, P., and Mitchell-Jones, T. (2006). The Dormouse Conservation Handbook, Second Edition. English Nature.

Ref 10: Arcadis Consulting (UK) Ltd (2018). Cog Moors WwTW – Proposed Advanced Anaerobic Digestion (AAD) Plant. Habitat Management Plan (Rev 2) (Report number 4798-S-202-HYD-XX-XX-RP-NX-10199).

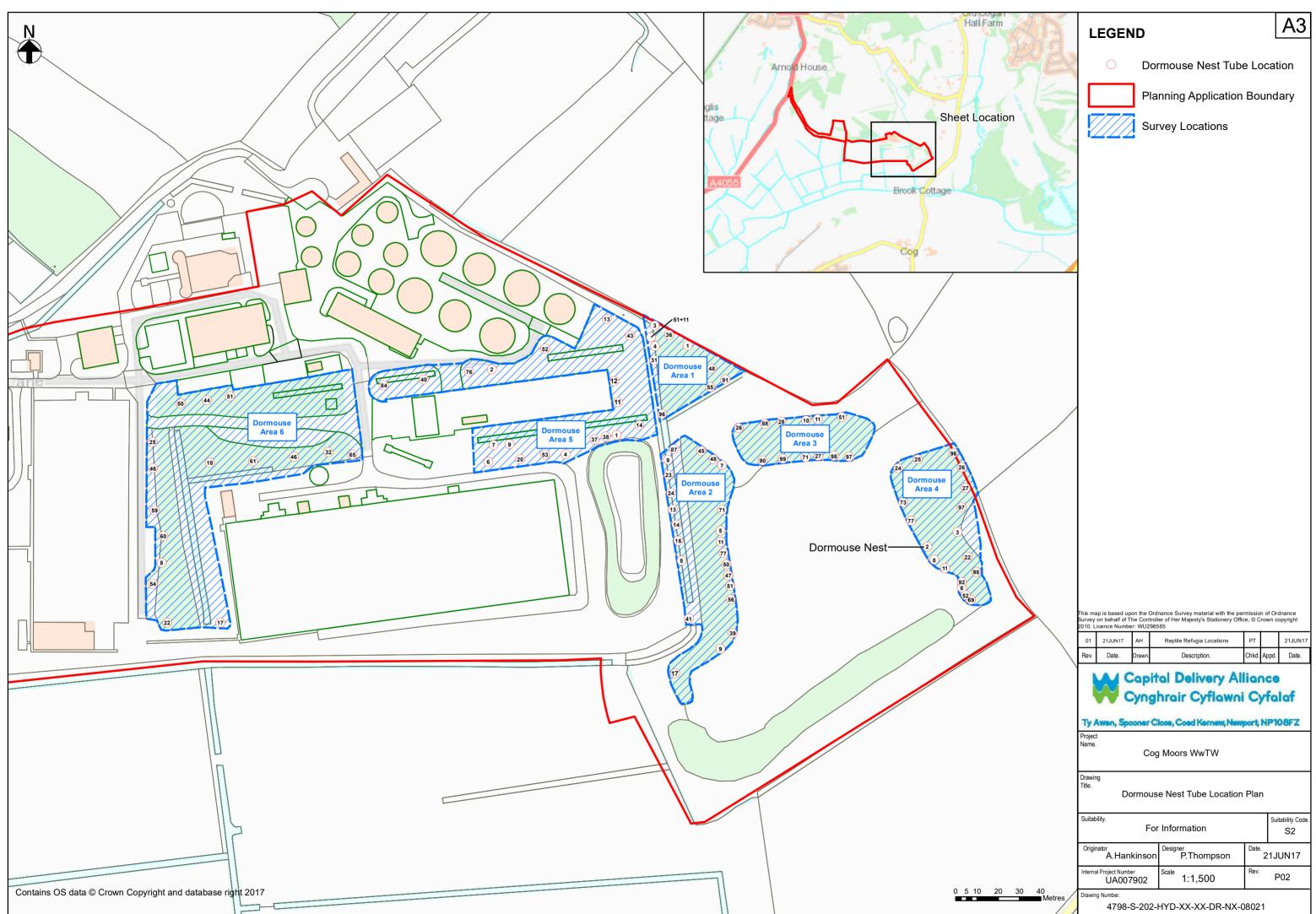
Ref 11: Arcadis Consulting (UK) Ltd (2018). Cog Moors WwTW – Proposed Advanced Anaerobic Digestion (AAD) Plant. Biodiversity Strategy (Rev 2) (Report number 4798-S-202-HYD-XX-XX-RP-NX-10192).

Ref 12: Arcadis Consulting (UK) Ltd (2018). Cog Moors WwTW – Proposed Advanced Anaerobic Digestion (AAD) Plant. Great Crested Newt Survey Report (Rev 4) (Report number 4798-S-202-HYD-XX-XX-RP-NX-10169).

Ref 13: Arcadis Consulting (UK) Ltd (2017). Cog Moors WwTW - Proposed Advanced Anaerobic Digestion (AAD) Plant. BS 5837: 2012. Tree Survey Report and Arboricultural Impact Assessment.

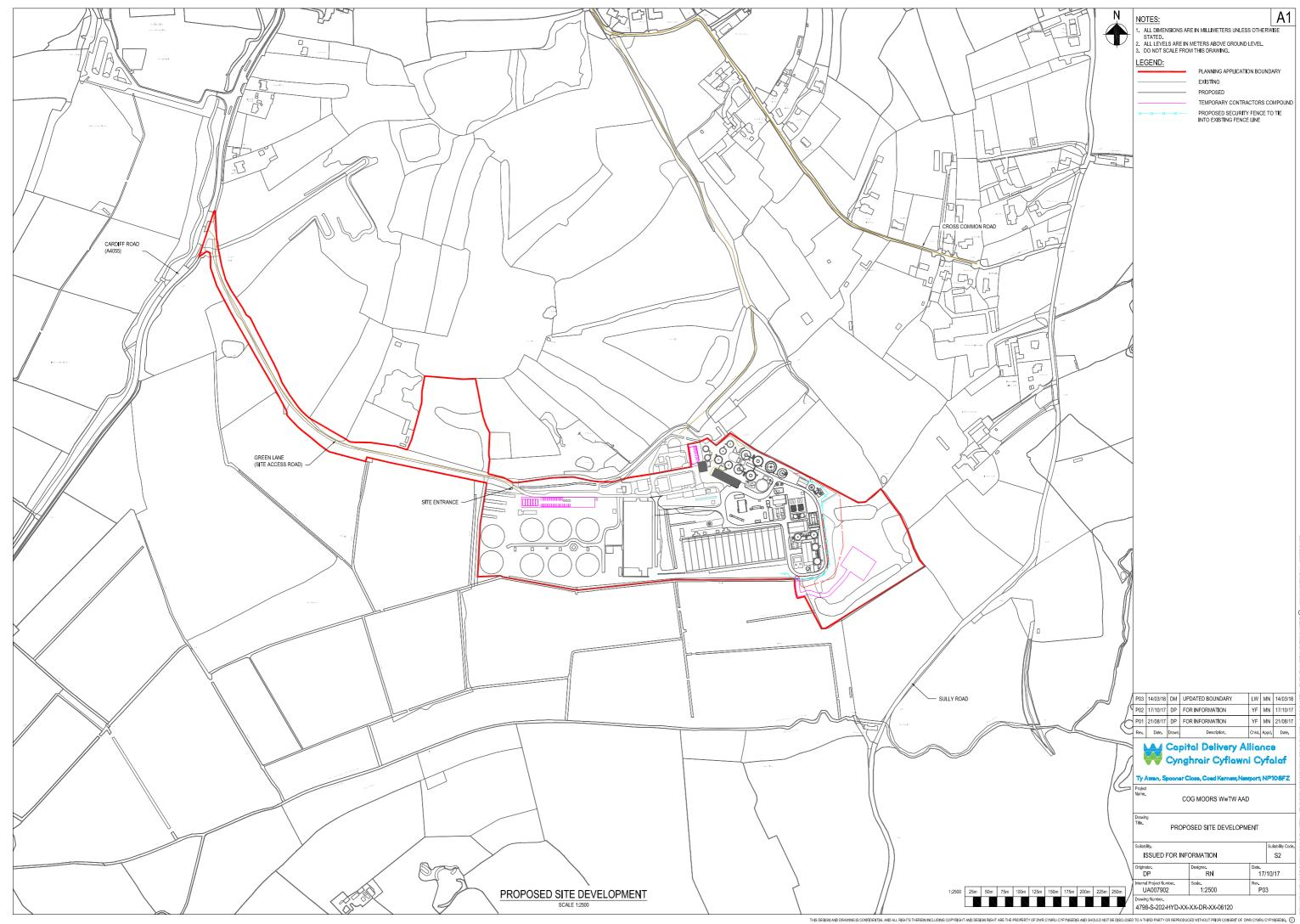
Drawings

Drawing 4798-S-202-HYD-XX-XX-DR-NX-08021 (Rev 02) - Dormouse nest tube location plan

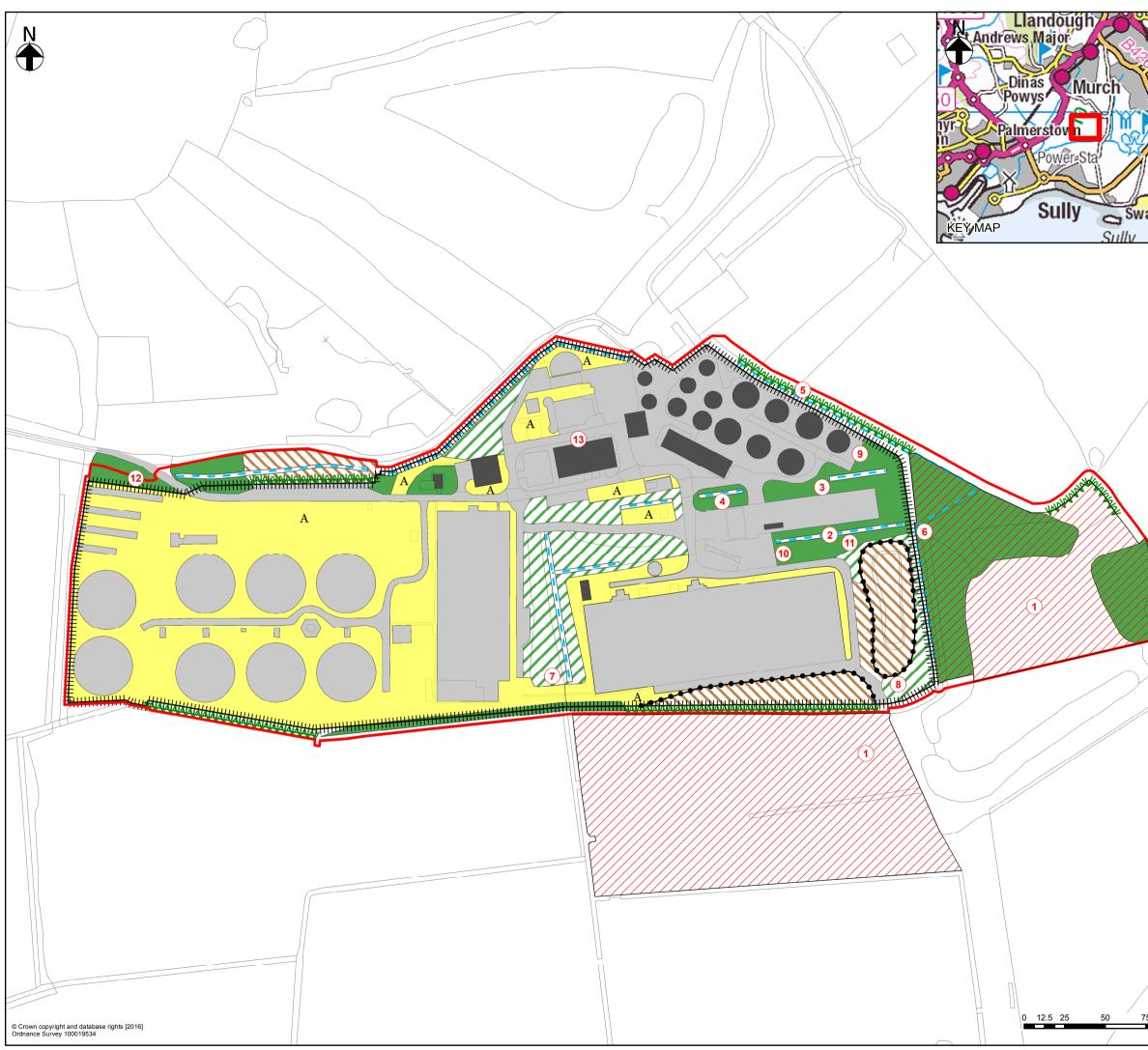


THIS DESIGN AND DRAWING IS CONFIDENTIAL AND ALL RIGHTS THEREIN INCLUDING COPYRIGHT AND DESIGN RIGHT ARE THE PROPERTY OF DWR CYMRU CYFYNGEDIG AND SHOULD NOT BE DISCLOSED TO A THIRD PARTY OR REPRODUCED WITHOUT PRIOR CONSENT OF DWR CYMRU CYFYNGEDIG ©

Drawing 4798-S-202-HYD-XX-XX-DR-XX-06120 (P03) – Proposed Site Development



Drawing 4798-S-202-MMB-06-LP-N1-G1-01001 - Phase 1 Habitat Map (existing WwTW)

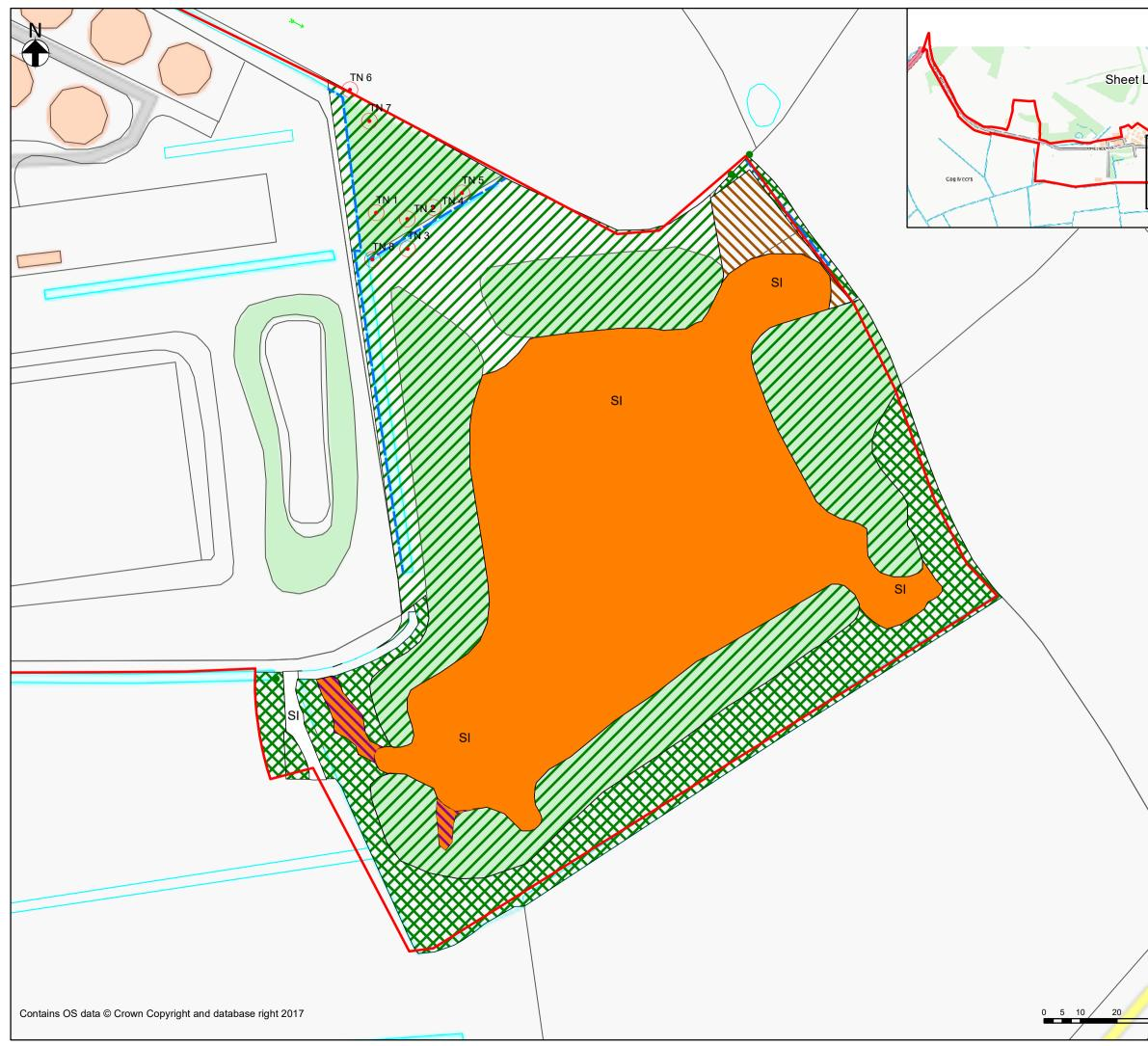


THIS DESIGN AND DRAWING IS CONFIDENTIAL AND ALL RIGHTS THEREIN INCLUDING COPYRIGHT AND DESIGN RIGHT ARE THE PROPERTY OF DWR CYMRU CYFYNGEDIG AND SHOULD NOT BE DISCLOSED TO A THIRD PARTY OR REPRODUCED WITHOUT PRIOR CONSENT OF DWR CYMRU CYFYNGEDIG ©

Image: A part of the second	 Target note Target note J2.3.1 - Hedge with trees - native species-rich J2.4 - Fence J2.6 - Dry ditch J2.8 - Earth bank A1.1.1 - Broadleaved woodland - semi-natural A1.1.2 - Broadleaved woodland - plantation 	<u>\</u> 3
Image: note VARV J2.3.1 - Hedge with trees - native species-rich Hitt: J2.4 - Fence J2.6 - Dry ditch Image: note J2.6 - Duity ditchings & infrastructure Image: note Description <	 Target note Target note J2.3.1 - Hedge with trees - native species-rich J2.4 - Fence J2.6 - Dry ditch J2.8 - Earth bank A1.1.1 - Broadleaved woodland - semi-natural A1.1.2 - Broadleaved woodland - plantation 	
Image: State Stat	PEN WAVAV J2.3.1 - Hedge with trees - native species-rich HIHH J2.4 - Fence Pen J2.6 - Dry ditch → J2.8 - Earth bank ■ A1.1.1 - Broadleaved woodland - semi-natural A1.1.2 - Broadleaved woodland - plantation	
Image: State Stat	Low HIIIIII J2.4 - Fence J2.6 - Dry ditch + + J2.8 - Earth bank A1.1.1 - Broadleaved woodland - semi-natural A1.1.2 - Broadleaved woodland - plantation	
2.3.5. Carth bank A1.1.1 - Broadleaved woodland - semi-natural A1.1.2 - Broadleaved woodland - plantation C3.1 - Other tail herb and fern - ruderal A1.1.2 - Broadleaved visual dem - ruderal J1.2 - Cultivated/disturbed land - amenity grassland J3.6 - Buildings & infrastructure J5. + Hardstanding Site Boundary Restricted Access - Not surveyed during PEA Rev Date Description <	J2.8 - Earth bank ■ A1.1.1 - Broadleaved woodland - semi-natural ■ A1.1.2 - Broadleaved woodland - plantation	
A1.1.1 - Broadleaved woodland - semi-natural A1.1.2 - Broadleaved woodland - plantation A1.1.2 - Other tall herb and fern - ruderal J1.2 - Cultivated/disturbed land - amenity grassland J3.3 - Buildings & infrastructure J5 - Hardstanding Site Boundary Restricted Access - Not surveyed during PEA Image: Site Boundary Image: Site Bounda	A1.1.1 - Broadleaved woodland - semi-natural A1.1.2 - Broadleaved woodland - plantation	
A1.1.2 - Broadleaved woodland - plantation Call Call <tr< th=""><th>A1.1.2 - Broadleaved woodland - plantation</th><th></th></tr<>	A1.1.2 - Broadleaved woodland - plantation	
Cater C3.1 - Other tall herb and fem - ruderal J.2 Cultivated/disturbed land - amenity grassland J.3.6 - Buildings & infrastructure J.5 - Hardstanding Site Boundary Restricted Access - Not surveyed during PEA Image: Site Boundary Restricted Access - Not surveyed during PEA Image: Site Boundary Image: Site Boundary <t< th=""><th></th><th></th></t<>		
ranbridge Image: A set and generating gene		
J3.6 - Buildings & infrastructure J5. Hardstanding Site Boundary Restricted Access - Not surveyed during PEA Provide and the second during the second during PEA Provide and the second during the second during PEA Provide and the second during the second during the second during PEA Provide and the second during the second d		
J5 - Hardstanding Site Boundary Restricted Access - Not surveyed during PEA Prevention Rev Data Description Child Apped Description Child Apped Description Copital Delivery Alliances Cynghrair Cyflowni Cyflolof Ty Amen, Spooner Close, Coed Kernew, Newport, NP108F2 Preiden Name Sultability Preiminary Preiminary Preiminary Preiminary Preiminary Preiminary Preiminary Drawing Tite: Phase 1 Habitat Map Suitability Preiminary Orginator JW Designer JB Date. 02/11/2011		
P2 00/11/2016 AV Pediminary Issue 16 CW 00/11/2016 P2 00/11/2016 AV Pediminary Issue 18 CW 00/11/2016 Rev Date Drewn Description Child Appd Date Nott MacDonald Bentley Mott MacDonald Bentley Mott MacDonald Bentley Mott MacDonald Bentley Description Child Cynghrair Cyflowni Cyfolaf Ty Avron, Spooner Close, Coed Kernew, Newport, NP10BF2 Projet South Sludge Strategy Drewing Tite. Phase 1 Habitat Map Suitability: Preliminary Cualability Preliminary Cualability Originator JW Designer JB Date. 02/11/2011 Verturel Projett Number Scale Rev. Date. 02/11/2011		
12 02/11/2016 04/1 Preliminary issue 18/1 02/11/2011 12 02/11/2016 04/1 Preliminary issue 18/1 02/11/2011 12 02/11/2016 04/1 Description 04/14 04/14 12 02/11/2016 04/14 Description 04/14 04/14 12 02/11/2011 02/11/2011 Description 04/14 04/14 12 01/14 01/14 01/14 01/14 04/14 14 01/14 01/14 01/14 01/14 01/14	Site Boundary	
Rev. Date. Drawn Description. Chkd. Appd. Det Mott MacDonald Bentley Capital Delivery Alliance Cynghrair Cyflawni Cyfalaf Ty Awon, Spooner Close, Cood Kernew, Newport, NP108F7 Project Project South Sludge Strategy Drawing Title. Phase 1 Habitat Map Suitability. Originator JW Designer JJB Date. 02/11/2010 Internal Project Number Scale	Restricted Access - Not surveyed during PEA	
Rev. Date. Drawn Description. Chkd. Appd. Det Mott MacDonald Bentley Capital Delivery Alliance Cynghrair Cyflawni Cyfalaf Ty Awon, Spooner Close, Cood Kernew, Newport, NP108F7 Project Project South Sludge Strategy Drawing Title. Phase 1 Habitat Map Suitability. Originator JW Designer JJB Date. 02/11/2010 Internal Project Number Scale		
Rev. Date. Drawn Description. Chkd. Appd. Det Mott MacDonald Bentley Capital Delivery Alliance Cynghrair Cyflawni Cyfalaf Ty Awon, Spooner Close, Cood Kernew, Newport, NP108F7 Project Project South Sludge Strategy Drawing Title. Phase 1 Habitat Map Suitability. Originator JW Designer JJB Date. 02/11/2010 Internal Project Number Scale		
Rev. Date. Drawn Description. Chkd. Appd. Det Mott MacDonald Bentley Capital Delivery Alliance Cynghrair Cyflawni Cyfalaf Ty Awon, Spooner Close, Cood Kernew, Newport, NP108F7 Project Project South Sludge Strategy Drawing Title. Phase 1 Habitat Map Suitability. Originator JW Designer JJB Date. 02/11/2010 Internal Project Number Scale		
Rev. Date. Drawn Description. Chkd. Appd. Det Mott MacDonald Bentley Capital Delivery Alliance Cynghrair Cyflawni Cyfalaf Ty Awon, Spooner Close, Cood Kernew, Newport, NP108F7 Project Project South Sludge Strategy Drawing Title. Phase 1 Habitat Map Suitability. Originator JW Designer JJB Date. 02/11/2010 Internal Project Number Scale		
Rev. Date. Drawn Description. Chkd. Appd. Det Mott MacDonald Bentley Capital Delivery Alliance Cynghrair Cyflawni Cyfalaf Ty Awon, Spooner Close, Cood Kernew, Newport, NP108F7 Project Project South Sludge Strategy Drawing Title. Phase 1 Habitat Map Suitability. Originator JW Designer JJB Date. 02/11/2010 Internal Project Number Scale		
Rev. Date. Drawn Description. Chkd. Appd. Det Mott MacDonald Bentley Capital Delivery Alliance Cynghrair Cyflawni Cyfalaf Ty Awon, Spooner Close, Cood Kernew, Newport, NP108F7 Project Project South Sludge Strategy Drawing Title. Phase 1 Habitat Map Suitability. Originator JW Designer JJB Date. 02/11/2010 Internal Project Number Scale	/	
Rev. Date. Drawn Description. Chkd. Appd. Det Mott MacDonald Bentley Capital Delivery Alliance Cynghrair Cyflawni Cyfalaf Ty Awon, Spooner Close, Cood Kernew, Newport, NP108F7 Project Project South Sludge Strategy Drawing Title. Phase 1 Habitat Map Suitability. Originator JW Designer JJB Date. 02/11/2010 Internal Project Number Scale		
Rev. Date. Drawn Description. Chkd. Appd. Det Mott MacDonald Bentley Capital Delivery Alliance Cynghrair Cyflawni Cyfalaf Ty Awon, Spooner Close, Cood Kernew, Newport, NP108F7 Project Project South Sludge Strategy Drawing Title. Phase 1 Habitat Map Suitability. Originator JW Designer JJB Date. 02/11/2010 Internal Project Number Scale		
Rev. Date. Drawn Description. Chkd. Appd. Det Mott MacDonald Bentley Capital Delivery Alliance Cynghrair Cyflawni Cyfalaf Ty Awon, Spooner Close, Cood Kernew, Newport, NP108F7 Project Project South Sludge Strategy Drawing Title. Phase 1 Habitat Map Suitability. Originator JW Designer JJB Date. 02/11/2010 Internal Project Number Scale		
Rev. Date. Drawn Description. Chkd. Appd. Det Mott MacDonald Bentley Capital Delivery Alliance Cynghrair Cyflawni Cyfalaf Ty Awon, Spooner Close, Cood Kernew, Newport, NP108F7 Project Project South Sludge Strategy Drawing Title. Phase 1 Habitat Map Suitability. Originator JW Designer JJB Date. 02/11/2010 Internal Project Number Scale		
Rev. Date. Drawn Description. Chkd. Appd. Det Mott MacDonald Bentley Capital Delivery Alliance Cynghrair Cyflawni Cyfalaf Ty Awon, Spooner Close, Cood Kernew, Newport, NP108F7 Project Project South Sludge Strategy Drawing Title. Phase 1 Habitat Map Suitability. Originator JW Designer JJB Date. 02/11/2010 Internal Project Number Scale		
Rev. Date. Drawn Description. Chkd. Appd. Det Mott MacDonald Bentley Capital Delivery Alliance Cynghrair Cyflawni Cyfalaf Ty Awon, Spooner Close, Cood Kernew, Newport, NP108F7 Project Project South Sludge Strategy Drawing Title. Phase 1 Habitat Map Suitability. Originator JW Designer JJB Date. 02/11/2010 Internal Project Number Scale	N	
Rev. Date. Drawn Description. Chkd. Appd. Det Mott MacDonald Bentley Capital Delivery Alliance Cynghrair Cyflawni Cyfalaf Ty Awon, Spooner Close, Cood Kernew, Newport, NP108F7 Project Project South Sludge Strategy Drawing Title. Phase 1 Habitat Map Suitability. Originator JW Designer JJB Date. 02/11/2010 Internal Project Number Scale		
Rev. Date. Drawn Description. Chkd. Appd. Det Mott MacDonald Bentley Capital Delivery Alliance Cynghrair Cyflawni Cyfalaf Ty Awon, Spooner Close, Cood Kernew, Newport, NP108F7 Project Project South Sludge Strategy Drawing Title. Phase 1 Habitat Map Suitability. Originator JW Designer JJB Date. 02/11/2010 Internal Project Number Scale		
Rev. Date. Drawn Description. Chkd. Appd. Det Mott MacDonald Bentley Capital Delivery Alliance Cynghrair Cyflawni Cyfalaf Ty Awon, Spooner Close, Cood Kernew, Newport, NP108F7 Project Project South Sludge Strategy Drawing Title. Phase 1 Habitat Map Suitability. Originator JW Designer JJB Date. 02/11/2010 Internal Project Number Scale		
Rev. Date. Drawn Description. Chkd. Appd. Det Mott MacDonald Bentley Capital Delivery Alliance Cynghrair Cyflawni Cyfalaf Ty Awon, Spooner Close, Cood Kernew, Newport, NP108F7 Project Project South Sludge Strategy Drawing Title. Phase 1 Habitat Map Suitability. Originator JW Designer JJB Date. 02/11/2010 Internal Project Number Scale		
Rev. Date. Drawn Description. Chkd. Appd. Det Mott MacDonald Bentley Capital Delivery Alliance Cynghrair Cyflawni Cyfalaf Ty Awon, Spooner Close, Cood Kernew, Newport, NP108F7 Project Project South Sludge Strategy Drawing Title. Phase 1 Habitat Map Suitability. Originator JW Designer JJB Date. 02/11/2010 Internal Project Number Scale		
Image: Source of the second		11/2016
Mott MacDonald Bentley Capital Delivery Alliance Cynghrair Cyflawni Cyfalaf Ty Awen, Spooner Close, Coed Kernew, Newport, NP108F2 Project Name. South Sludge Strategy Drawing Title. Drawing Title. Phase 1 Habitat Map Suitability. Preliminary Preliminary Designer JJB Date. 02/11/2010 Internal Project Number Scale Rev.	Rev. Date. Drawn. Description. Unko. Appd. D	ate.
Mott MacDonald Bentley Capital Delivery Alliance Cynghrair Cyflawni Cyfalaf Ty Awen, Spooner Close, Coed Kernew, Newport, NP108F2 Project Name. South Sludge Strategy Drawing Title. Drawing Title. Phase 1 Habitat Map Suitability. Preliminary Preliminary Designer JJB Date. 02/11/2010 Internal Project Number Scale Rev.		
Capital Delivery Alliance Cynghrair Cyflawni Cyfalaf Ty Awen, Spoorer Close, Cood Kernew, Newport, NP108F7 Project Name. South Sludge Strategy Drawing Title. Phase 1 Habitat Map Suitability. Preliminary Originator JW Designer JJB Date. 02/11/2010 Internal Project Number		
Cynghrair Cyflawni Cyfalaf Ty Awen, Spooner Close, Coed Kernew, Newport, NP108F2 Project Name. South Sludge Strategy Drawing Title. Phase 1 Habitat Map Suitability. Preliminary Originator JW Designer JJB Date. 02/11/2010 Internal Project Number Scale	Mott MacDonald Bentley	
Ty Awen, Spooner Close, Coed Kernew, Newport, NP108F2 Project Name. South Sludge Strategy Drawing Title. Phase 1 Habitat Map Suitability. Preliminary Originator JW Designer JB Date. 02/11/2010 Internal Project Number Scale	Capital Delivery Alliance	
Project Name. South Sludge Strategy Drawing Title. Phase 1 Habitat Map Suitability. Preliminary Preliminary PRE Originator JW Designer JJB Date. 02/11/2010	Cynghrair Cyflawni Cyfalad	F
Project Name. South Sludge Strategy Drawing Title. Phase 1 Habitat Map Suitability. Preliminary Preliminary PRE Originator JW Designer JJB Date. 02/11/2010	Ty Away, Spanner Close, Coad Kernew Newmort ND1006	7
South Sludge Strategy Drawing Title. Phase 1 Habitat Map Suitability. Preliminary Originator JW Designer JJB Date. 02/11/2010 Internal Project Number Scale		-
Title. Phase 1 Habitat Map Suitability. Preliminary Originator JW Designer JJB Date. 02/11/2010 Internal Project Number Scale Rev.	Project	
Title. Phase 1 Habitat Map Suitability. Preliminary Originator JW Designer JJB Date. 02/11/2010 Internal Project Number Scale Rev.	Project Name.	
Suitability. Preliminary Suitability 0 Originator Designer JJB Date. 02/11/2010 Internal Project Number Scale Rev.	Project Name. South Sludge Strategy	
Preliminary PRE Originator Designer JJB Date. JW Designer JJB 02/11/2010 Internal Project Number Scale Rev.	Project Name. South Sludge Strategy Drawing	
JW JJB 02/11/2010	Project Name. South Sludge Strategy Drawing Title. Phase 1 Habitat Map	
Internal Project Number Scale Rev.	Project Name. South Sludge Strategy Drawing Title. Phase 1 Habitat Map Suitability. Suitability	
QN29 1:2,250 P2	Project Name. South Sludge Strategy Drawing Title. Phase 1 Habitat Map Suitability. Preliminary PR Originator Designer Date.	E
75 100	Project Name. South Sludge Strategy Drawing Tritle. Phase 1 Habitat Map Suitability. Preliminary PR Originator JW Designer JJB Date. 02/11/20	E
75 100 Metres 4798-S-202-MMB-06-LP-N1-G1-01001	Project Name. South Sludge Strategy Drawing Title. Phase 1 Habitat Map Suitability. Preliminary PR Originator JW Designer JJB Date. 02/11/20 Internal Project Number Scale 1:2,250 Rev. P2	E

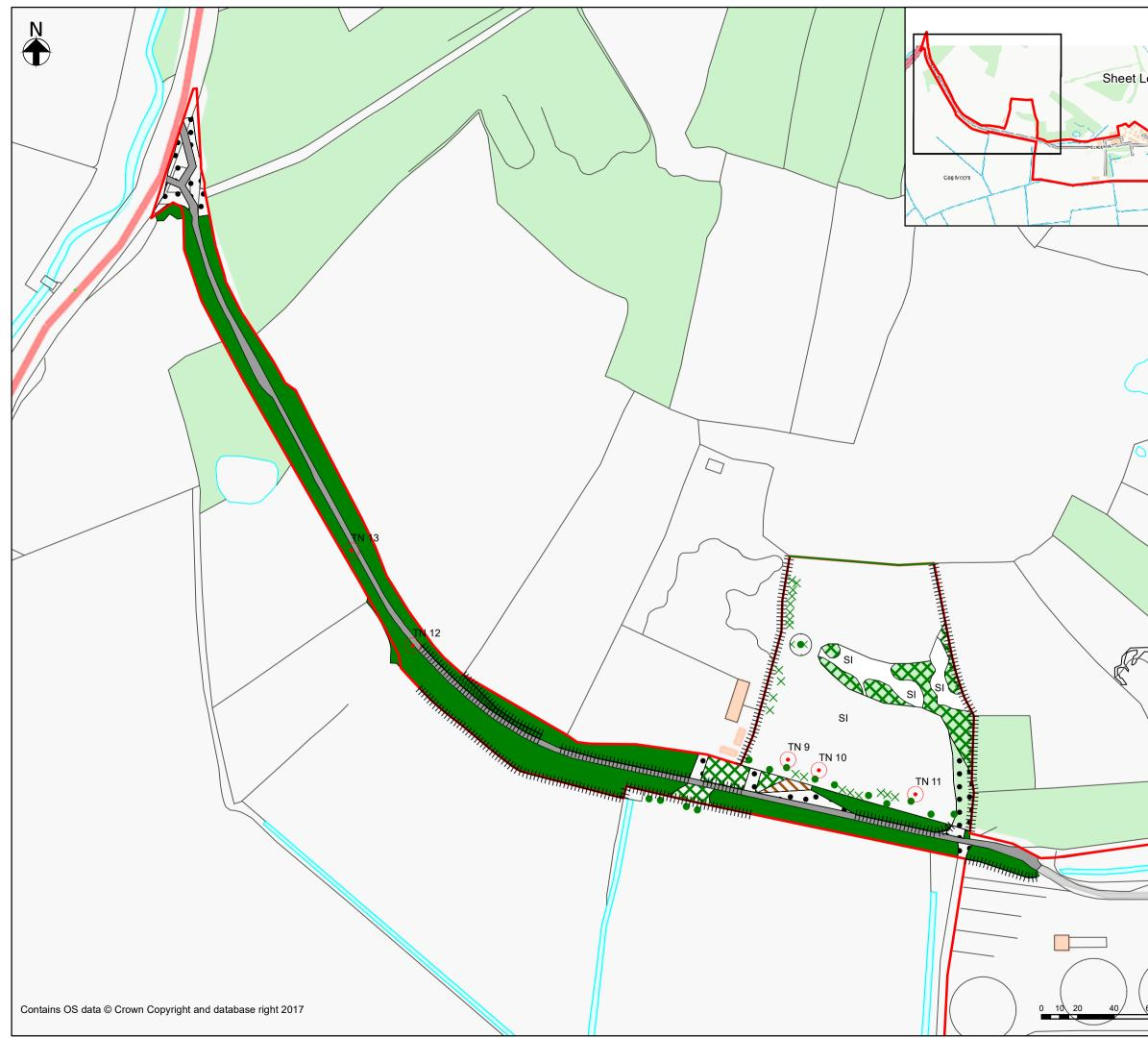
THIS MAD IS RASED LIDAN THE CODMANCE SUBJECEV MATERIAL WITH THE DERMISSION OF ORDMANCE SUBJECY ON BEHALF OF THE CONTROLLER OF HER MALESTYS STATIONARY OF

Drawing 4798-S-202-HYD-XX-XX-DR-NX-00005 (Rev P02) – Cog Moors WwTW Phase 1 Habitat Survey



THIS DESIGN AND DRAWING IS CONFIDENTIAL AND ALL RIGHTS THEREIN INCLUDING COPYRIGHT AND DESIGN RIGHT ARE THE PROPERTY OF DWR CYMRU CYFYNGEDIG AND SHOULD NOT BE DISCLOSED TO A THIRD PARTY OR REPRODUCED WITHOUT PRIOR CONSENT OF DWR CYMRU CYFYNGEDIG O

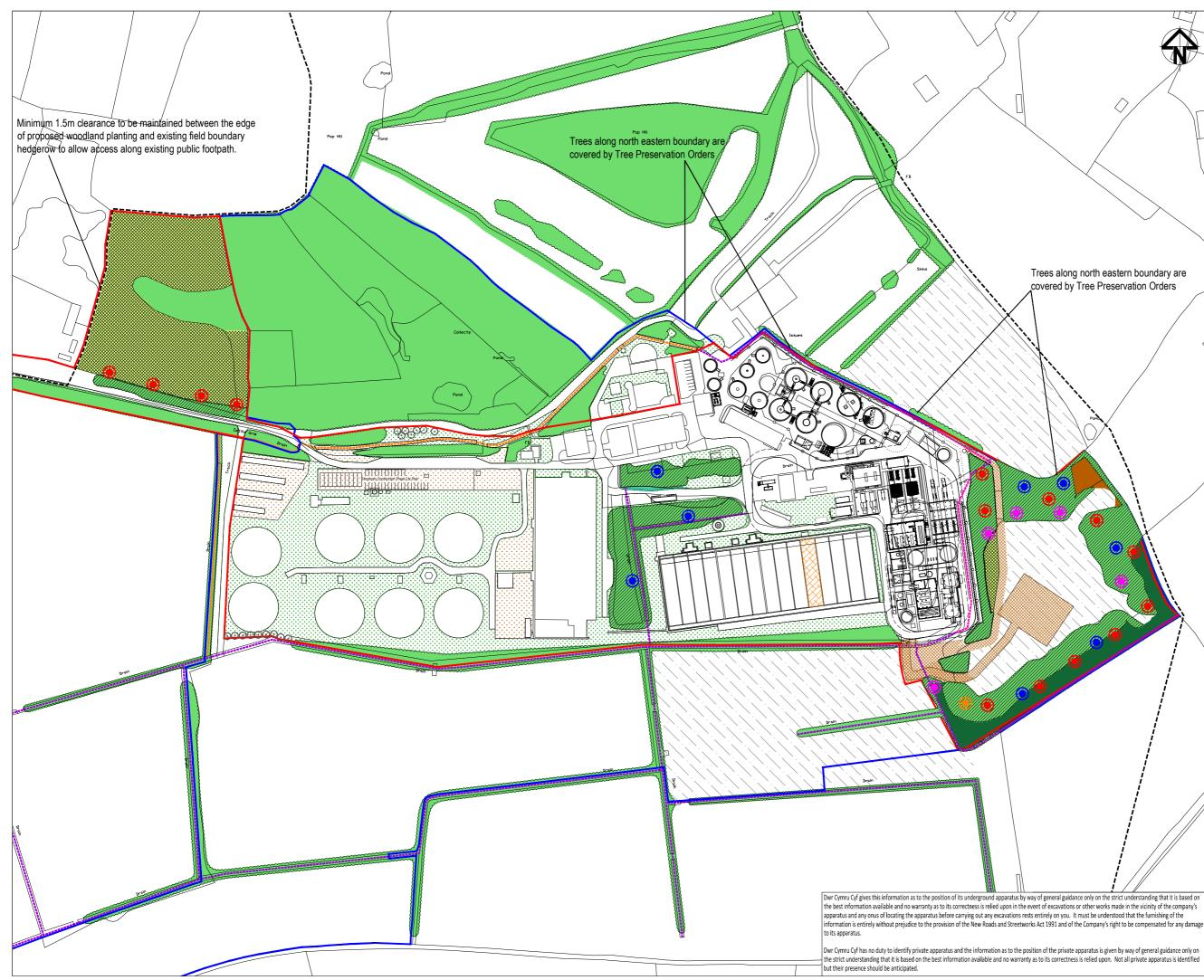
	LEGE	ND			A3					
		Plannir	ng Application Bou	undary						
Location	•	Target	Note							
	×	Scatter	ed Scrub							
		Intact S	Species Poor Hed	gerow						
	++++++++++	Fence								
		Dry Dit	ch							
	•	Scatter	ed Tree							
	Habitat	t Туре								
		Hardsta	Inding							
		Semi-N	atural Broadleaved	Woodla	ind					
	••	Bare Gr	ound							
		Tall Ruc	leral							
	$\times \times \times$	Scattere	ed Scrub							
	\mathbf{X}	Dense S	Scrub							
		Marshy	Grassland							
		Broadle	aved Woodland - P	lantatio	n					
	SI	SI Neutral Grassland - Semi-Improved								
	SI	Poor Gr	assland (Semi-Imp	roved)						
	This map is base Survey on behalf 2010. Licence Nu	of The Controll	nance Survey material with the per ler of Her Majesty's Stationery Offic 565	mission of Or ce, © Crown o	dnance opyright					
	01 19JUN1		Initial Issue	JP	19JUN17					
	Rev. Date.		Description.	Chkd. Appd.	Date.					
			al Delivery All hrair Cyflawni							
	Ty Awao		lose, Coed Kernew, Newy		Self-self-					
	Project Name.									
		Cog	Moors WwTW							
\sum	Drawing Title.	Cog Moors	s WwTW Phase 1 Hat	oitat Surv	rey					
50	Suitability.	For	Information	Sui	tability Code. S2					
	Originator A.H	ankinson	Designer J.Player	Date. 19J	UN17					
	Internal Project Number Scale Rev. P02									
30 40 Metres	Drawing Number. 4	1798-S-20	I)2-HYD-XX-XX-DR-N)	K-00005						



THIS DESIGN AND DRAWING IS CONFIDENTIAL AND ALL RIGHTS THEREIN INCLUDING COPYRIGHT AND DESIGN RIGHT ARE THE PROPERTY OF DWR CYMRU CYFYNGEDIG AND SHOULD NOT BE DISCLOSED TO A THIRD PARTY OR REPRODUCED WITHOUT PRIOR CONSENT OF DWR CYMRU CYFYNGEDIG O

	LEGE	ND			A3				
		Plannir	ng Application Bou	undary	,				
Location	•	Target	Note						
)	×	Scatter	ed Scrub						
		Intact S	Species Poor Hed	gerow	,				
	++++++++++	Fence							
		Dry Dit	ch						
	•	Scatter	ed Tree						
	Habitat	Туре							
		Hardsta	nding						
(Semi-Na	atural Broadleaved	Woodl	and				
	••	Bare Gr	ound						
		Tall Rud	leral						
	$\times \times \times$	Scattere	ed Scrub						
	$\mathbf{X}\!\!\mathbf{X}\!\!\mathbf{X}$	Dense S	Scrub						
		Marshy	Grassland						
		Broadle	aved Woodland - P	lantatio	on				
	SI	Neutral	Grassland - Semi-I	mprove	ed				
	SI Poor Grassland (Semi-Improved)								
	This map is base	d upon the Ord	nance Survey material with the per	mission of C	Ordnance				
	Survey on behalf 2010. Licence Nu	of The Controll Imber: WU2985	er of Her Majesty's Stationery Offic 565	ce, © Crown	copyright				
	01 19JUN1 Rev. Date.	7 AH Drawn.	Initial Issue Description.	JP Chkd. Appo	19JUN17 J. Date.				
		Capit	al Delivery All	liance	0				
		Cyng	hrair Cyflawni	Cyfe	alaf				
7		Spooner C	lose, Coed Kernew, Newy	port, NP	108FZ				
	Project Name.	Cog	Moors WwTW						
	Drawing	_							
	Title.	Cog Moors	s WwTW Phase 1 Hat	oitat Sur	vey				
	Suitability.	For	Information	S	uitability Code. S2				
\frown	Originator A.H	ankinson	Designer J.Player	Date. 19	JUN17				
	Internal Project Number UA007902 Scale 1:2,000 P02								
60 80 Metres	Drawing Number. 4	798-S-20	2-HYD-XX-XX-DR-N	K-00005	5				
BE DISCLOSED TO A THIRD PA	ARTY OR REPRC	DUCED WITH	OUT PRIOR CONSENT OF DWR	CYMRU CY	FYNGEDIG ©				

Drawing 4798-S-202-HYD-XX-XX-DR-NX-06127 (P06) – Landscape Mitigation Plan



ų.	LE	GEND:							A1
			anni	ina A	pplication	Roundary		L	/ \
				-		ship Boundar	y		
		P	ublic	: Rigl	hts of Way				
X			ite of	f Imp	ortance fo	r Nature Con	serva	ation	(SINC)
	•:•:	E	xistir	na Ar	menity Gra	ISS			
~ / \	<u> </u>			•					
	<u>د</u>		astin	ng ir	ee and shr	rub planting			
	U	E E	xistir	ng Tr	ree planting	g to be mana	ged f	or bio	odiversity
						be managed	l as		
					ich Grassla				
\angle		∠s	INC	Gras	ssland Mar	nagement Are	a		
$\langle \$		Pi	ropo	sed	Amenity G	rassland			
	\otimes	PI	ropo	sed	Species Ri	ich Grassland	I		
	\otimes	PI	ropo	sed	Woodland	Belt Planting			
\sim		~~~~~				0			
~ \	<u> </u>	la	all Ri	uder	al				
		D	ense	e Scr	ub				
		⊙ P	ropo	osed	Individual	Tree Planting	1		
with a sector in the surder states		~~~~~				l for Wildlife			
orth eastern boundary are ee Preservation Orders				Vest	•				
		×			DUX				
		×	at B						
		🥑 н	liber	nacu	ilum to be	created			
		e l			e Nest Box				
				-	phemeral I	Ditch			
					ry Ditch	Ditab			
		F	· -		Drainage I	Outline			
		in Name			non Name Forestry Tra	Specification	9	% in M	ix
X /						1+1 Forestry			
Pond		ylus avellan		Hazel		transplant; Bar root; 1.5m spac			4%
J \		ercus robur pinus betulu		Pedur Hornb		As above. As above.			4% i%
		taegus nogyna	ŀ	Hawth	horn	As above.		6	1%
		inus avium ustrum vulga			Cherry Privet	As above. As above.	_		% %
i i	Ma	lus sylvestris r campestre	5 (Crab A	Apple Maple	As above. As above.			%
	Vib	urnum lanta	na \	Wayfa	aring-Tree	As above.	_	4	% %
	Cor	bus aucupar nus sanguin		Rowa Dogw	ood	As above. As above.			1%
		iicera iclymenum	ŀ	Hone	ysuckie	2L Pot; 1.5m spacing.		2	%
	Fra	ngula alnus	4	Alder		1+1 Forestry transplant; Bar	e	2	%
	Rha	amnus	_			root; 1.5m spac	ing.		
		hartica onymus	-	Buckt		As above.	_		:%
	eur	opaea nus padus	_	Spind	le herry	As above. As above.	_		%
					incity.				
	San	nbucus nigra	E	Elder		As above.		-	:%
	llex	aquifolium	ŀ	Holly		2L Pot; 1.5m spacing.		1	%
j\		dera helix		lvy		2L Pot; 1.5m spacing.		1	%
	Ind	ividual Tree:				2x, 3 Breaks,Ft	nd,		\neg
	Que	ercus robur	F	Pedur		BR, 1.5-1.75m. spacing		4	0%
/ i	Aln	us glutinosa	1	Alder		As above.		3	0%
İ	Pru	nus avium		Wild	Cherry	2x, 5 Breaks,Ftl BR, 1.5-1.75m.		3	0%
!	Ľ					spacing			
į	P06	13.03.18	DM	-	DATED BOL		LF	LW	13.03.18
İ	P05 P04	12.02.18 31.01.11	DM DM	+	IRD ISSUE	S MOVED	LF LF	LW	12.02.18 31.01.11
ĺ	P04	19.12.17	RG	+	COND ISSUE	c	LF SF	LW	19.12.17
/	P02	25.10.17	RG	+	COND ISSU		SF	LW	25.10.17
ļ	P01	27.07.17	RG	FIR	ST ISSUE		SF	LW	21.06.17
İ	Rev.	Date.	Drawr	n.	Descri	ption.	Chkd.	Appd.	Date.
! /			201	pit	al De l	ivery Al	lia	nce	
		VV () Yr	ngł	nrair C	Cyflawn	i C	yfc	laf
I ///	ТУ	Awen, Spi	bood	r Cl	cee, Coed	Kernew, New	port	NP	OBFZ
! ///	Projec	ż							
///	- verme			CO(G MOORS	WwTW AAD			
<i>i ///</i>	Drawi	ng			FIGUF	RE 10			
<u>! / //</u>	Title.		LA	NDS		TIGATION PL	AN		
nly on the strict understanding that it is based on her works made in the vicinity of the company's	Suitat	pility.						Su	tability Code.
t be understood that the furnishing of the		NFORMAT	TION						S2
ompany's right to be compensated for any damage	Origin F	ator. R.G.			Designer. S.F.		Date.	21.06	.17
ratus is given by way of general guidance only on		al Project Numb JA007902	er.		Scale. 1:1250	@A1	Rev. F	P06	
	. `					-		-	

wing Nurr THIS DESIGN AND DRAWING IS COMPEDITIVE, AND ALL NIGHTS THEREIN NICLUDING COPPRIDAT AND DESIGN NIGHT ARE THE PROPERTY OF DWR CYMINU CYFYNGEDIG AND SHOLD NOT BE DISCLOSED TO A THRID PARTY OR REPRODUCED WITHOUT PRIOR CONSENT OF DWR CYMINU CYFYNGEDIG.

4798-S-202-HYD-XX-XX-DR-NX-06127



Arcadis Consulting (UK) Limited

Arcadis Cymru House St Mellons Business Park Fortran Road Cardiff CF3 0EY United Kingdom

T: +44 (0)29 2079 9275

arcadis.com